Case No. <u>CH-PRES-2021-00001</u> (for office use only)



Kansas City Register of Historic Places Application and Nomination Form (H/O Overlay Zoning)

This form is for use in nominating or requesting determinations for individual properties and districts. Complete each item by marking "x" in the appropriate box or by entering the information requested. If an item does not apply to the property being documented, enter "N/A. " For functions, architectural classification, materials, and areas of significance, please refer to the National Register Bulletin 16A: How to Complete the National Register Form. The bulletin is available online at http://www.nps.gov/history/nr/publications/bulletins/nrb16a/. Place additional entries and narrative items on continuation sheets.

1. Name of Site or District	
Historic Name(s)Aiken, Austin, Miller & Donahue House as part of Santa	Fe Place Historic District
Are you amending an existing historic district? If yes, Name of District	
2. Location	
Address if Individual Designation 2628 Victor Street	
Street Boundaries if a District	
County Jackson Zip Code(s) 64128 County	ncil District 3
3. Geographical Data	
Acreage of Site or District .186	
Legal Description (If a district please attach legal description on a continuation sheet Lot 29 Block 3, Santa Fe Place	
Boundary Justification (Explain why the boundaries were selected below or on a cor The parcel that is historically associated with the house.	ntinuation sheet using the attached template)
Zoning Classification for Site or District R-1.5a	
4. Applicant Information	
Applications are now submitted through CompassKC. Please contact the Histo submission. (816)513-2902.	oric Preservation Office for instructions on
5. Property Owner(s) (If in a district please enter 'multiple' and work with City	Planning Staff for an owners list)
Name/Title Kiva N. Miller & Jewell Donahue Street & Number 2628 Victor	Telephone 816-507-9895
City or Town Kansas City	State Mo. Zin Code 6/128

Aiken, Austin, Miller & Donahue House Name of Historic Site or District

6. Class	ification					
Ownership of Property (check as many boxes as apply)		Category of Property (check only one box)	Nui	nber of Resou	rces within Property	
				Contributing	Noncontributing	
\boxtimes	private	⊠ Building(s)		1	1	Buildings
	public-Local	District		0	0	District
	public-State	Site		0	0	Site
	public-Federal	Structure		0	0	Structure
		Object		0	0	Object
				1	1	Total
(Enter "N/A	related multiple prop " if property is not part of a in Place Historic District	multiple property listing)		mber of contrik he National Re	outing resources pre gister	viously listed
7. Functi	on or Use					
Historic (Please ent	Function(s) er historic functions, i.e., sin	ngle family dwelling)		Current Fu (Please enter	unction(s) current functions, i.e., sing	le family dwelling)
Domes	tic: Single family Dwelling			Domestic: Sir	ngle Family Dwelling	
8. Descr	iption tural Classification			Materials		
		tural styles i.e. Colonial Revival, etc.)			ninate materials of the build ct)	lings on the site
Americ	an Four-Square: Kansas Cit	ty Shirtwaist		foundation		
				walls	Brick	
				roof	Composite	

Narrative Description

(Describe the historic and current condition of the property on one or more continuation sheets using the attached template)

Aiken, Austin, Miller & Donahue House

Name of Historic Site or District

9. Statement of Significance	
Applicable Kansas City Register Criteria	Areas of Significance
(Mark "x" in one or more boxes for the criteria qualifying the property for Kansas City Register listing.)	(enter categories from instructions)
☑ A Property is associated with events that have made	Community Planning
a significant contribution to the broad patterns of	Architecture
our history.	Architecture
☐ B Property is associated with the lives of persons	Social History
significant in our past.	
☑ C Property embodies the distinctive characteristics	
of a type, period, or method of construction or represents the work of a master, or possesses	
high artistic values, or represents a significant and	
distinguishable entity whose components lack individual distinction.	
individual distinction.	
D Property has yielded, or is likely to yield,	Period of Significance
information important in prehistory or history.	1912-Present
Criteria Considerations	
(Mark "x" in all the boxes that apply.)	Significant Dates
Property is:	1912
☐ A owned by a religious institution or used for	
religious purposes.	Cignificant Dayson
☐ B removed from its original location.	Significant Persons (Complete if Criterion B is marked above)
_	
C a birthplace or grave.	Cultural Affiliation
D a cemetery.	
☐ E a reconstructed building, object, or structure.	
☐ F a commemorative property.	Architect/Builder
☐ G less than 50 years of age or achieved significance within the past 50 years.	
main are past of yours.	
Namethy Ctatament of Cincillians	
Narrative Statement of Significance (Explain the significance of the property on one or more continuation)	ation sheets using the attached template)

10. Major Bibliographical References

Bibliography

(Cite the books, articles, and other sources used in preparing this form on one or more continuation sheets using the attached template)

11. Additional Documentation

The following items must be included with a final application and nomination. Staff will work with the applicant to prepare these items.

- Maps: For an Individual Landmark: Site map showing location of buildings and proposed boundary.
 For a Historic District: Map showing building footprints, the boundary of district, and the buildings that are contributing or noncontributing to the district.
- **2. Photographs:** Representative high quality photographs of the historic site or district on a CD and one set of prints 4x6 or larger.

Name of Historic Site or District

11. Additional Documentation (continued)

FAX (816) 513-2899

3. Historic Resource Survey Forms: A survey form must be prepared for every building, except non-contributing outbuildings, in the proposed designation area, whether a district or an individual landmark. Please contact the Historic Preservation office to see if there is a form already prepared.

Other items may be required by the Commission to assess whether the site or district meets the requirements for listing on the Kansas City Register of Historic Places. Staff will work with you to make sure the nomination is complete.

Return form to: Historic Preservation Office, Long Range Planning & Preservation Division City Hall, 16th Floor, Room 1603 414 East 12th Street Kansas City, MO 64106 (816) 513-2902

12. Fees

1. A fee is required to process the application and will be billed through CompassKC. Please contact the Historic Preservation Office for the current fee schedule.

Section					
Number	8	Page	5	Site or District Name	Aiken, Austin, Miller & Donahue House
		_			

DESCRIPTION

The Aiken, Austin, Miller & Donahue House is two-and-one-half stories tall and sits on a typical urban parcel within the Santa Fe Place neighborhood which is approximately 50 feet wide and 160 feet deep, with a deep setback matching all the other homes on the block. A full-facade, deep front porch is anchored by two heavy, limestone squared piers supporting a pedimented gable roof. The two and a half story home features cut limestone on the foundation level and first story of the house and front porch. The second story is clad in in vinyl lap siding.

The entrance on the southwest bay is flanked by rectangular leaded glass side lights. The eastern façade features a rectangular bay window with hipped roof. The western façade features another rectangular bay window with a secondary entrance located below the bay. On the southern front façade, three consecutive windows are in the pedimented gable. The double hung windows have been replace with vinyl double hung windows that match the original configuration.

All trim has been covered in vinyl to create a flush façade. Photographs indicated carved modillions exist beneath the eaves of all roofs. Wide eaves and heavy sills and lintels accentuate the symmetry of the home. The upper eaves appear to have been covered by a vinyl soffit. Wide vinyl flashing covers the connection between the eave and the wall. The roof is currently clad in asphalt/composite shingles and now includes contemporary aluminum guttering and drain pipes in white. A stone chimney is located on the southeast corner where a painted brick utility chimney is located on the northwest corner of the gabled roof.

The rear, northern façade has a modern wood deck and an additional entrance to the first floor of the house. A new three bay garage completed in 2021, (noncontributing) is situated at the northwest corner of the property. The garage is clad in metal siding with a side gabled roof.

The interior retains much of its original woodwork including six-panel doors, staircases featuring prairie-style posts and deep curtails, pocket doors, ¾ height fireplace mantel, eight-inch baseboards and floors as well as the original fireplace surrounds, doorknobs and decorative escutcheons. The main bathroom features original fixtures and marble subway tile.

INTEGRITY

The house maintains its original floor plan and the interior retains the majority of its original details. While the windows have been replaced, the new windows match the configuration of the original and no openings were altered. There is vinyl siding covering the original stucco, but the house still conveys the style of a Kansas City Shirtwaist and would still be contributing to the Santa Fe Place Historic District.

Section					
Number	9	Page	6	Site or District Name	Aiken, Austin, Miller & Donahue House

STATEMENT OF SIGNIFCANCE

The Aiken, Austin, Miller & Donahue is an excellent example of a traditional, Kansas City Shirtwaist style house. Located at 2628 Victor Street, the residence is a contributing property to the National Register of Historic Places in the Santa Fe Place Historic District in Kansas City, Jackson County, Missouri. The District is nominated under Criteria A and C in the areas of Architecture, Community Planning and Development for its "exceptional importance to Kansas City's African American community from 1931 to the present for making a substantial contribution to a better understanding of the broader patterns of Kansas City's historical development and to the historical development of the African American Civil Rights Movement." Over 540 of the included properties in the National Register Nomination are Shirtwaist or Bungalow style homes.

Santa Fe Place was initially part of Jones Lockridge's farm purchased in 1836. The plot of land was located along the Santa Fe Trail as it approached Westport Landing and the Town of Kansas. Eventually descendants Nannie J. (Lockridge) Bell and Victor Bell subdivided the farm to be sold as individual lots. In 1895, the Board of Park Commissioners of Kansas City issued ordinance number 6734 designating lands to be used for Boulevards. Benton Boulevard was to be located through Santa Fe Place.

Constructed in 1912, the home was built mid-way through the decade-long period (1902-1912) of construction of homes on Victor between Prospect Avenue and Benton Boulevard. (One home, 2600 Victor, at the northeast corner of Prospect and Victor, was built in 1916.) This one-block section of Victor currently consists of 26 parcels, 25 of which contain remarkably intact single family dwellings, all similar renditions of the traditional American Foursquare architectural style. (One parcel contains a home constructed in 1993.) The home fits into the block's setting by having size, mass, use and materials similar to adjacent buildings.

Santa Fe Place proves to be a lasting and important entity in that it provides an urban area with a stable physical identity. The architectural cohesiveness of the neighborhood clearly distinguishes it from surrounding neighborhoods. Platted in 1897, Santa Fe Place was one of the first planned neighborhoods in Kansas City. The design and development are reflective of Daniel Burnham's City Beautiful ideals in which design should not be separated from social issues and should encourage civic pride and engagement. The architectural styles represented in the neighborhood reflect a transformation in the lifestyles of the middle class from the late 1800s to the early 1900s. A sense of continuity, calm and orderliness is manifested in the scale, texture and use of the homes along the 2600 block of Victor as well as throughout the Santa Fe Place neighborhood.

"Santa Fe Place became the first major residential neighborhood in Kansas City where upper and middle class Blacks found a totally residential area, in which to live and which reflected their educational and economic backgrounds. Black migration into this district marked the first geographical separation of upper and middle-class Blacks from working and lower-class Blacks. Its integration is of exceptional importance to the history of the Black Civil Rights Movement in Kansas

Section					
Number	9	Page	7	Site or District Name	Aiken, Austin, Miller & Donahue House
		-			

City and in Missouri. Black public sentiment toward the District emanates from the success of integration struggles and from a sense of satisfaction which Blacks took into moving into homes which architecturally spoke of accomplishment. Today, Kansas City's Black political, business, and religious leaders still dominate the neighborhood." Victor and Lockridge are two streets that only exist in Santa Fe Place.

Charles Aiken was a builder in Kansas City at the turn of the century. He constructed this house to be his personal home in 1912. Charles passed away in 1920 and his widow, Rachel lived there until she passed away in 1943. From 1939 to 1949, Rachel Aiken's nephew Roy Bowsher and his wife Marie lived in the house before eventually selling. In 1952, as Santa Fe Place began to see rapid racial change in the demographics of homeowners in the neighborhood, Jesse and Ida Mae Austin purchased the home. At the time they were pressers at Louis Walter & Co., but they eventually opened Austin's Self Service Laundry, located at 3613 E 27th Street, five years later in 1957. Ida Mae Austin passed away in 1998. Shortly after in 1999, the current owners, Kiva Miller and Jewell Donahue purchased the home.

The name 'Aiken, Austin, Miller & Donahue House' reflects the names of the three longtime owners of the house throughout time.

Legal Description

Lot 29, Block 3 of the Santa Fe Place subdivision.

Boundary Justification

The Aiken, Austin, Miller & Donahue House sits on its original, .186-acre parcel associated with the house.

Section					
Number	10	Page	8	Site or District Name	Aiken, Austin, Miller & Donahue House
		•'			

BIBLIOGRAPHY

Bennett, Edward H. and Burnham, Daniel. 1909 Plan for Chicago. Chicago, IL: Commercial Club of Chicago, 1909

Jackson-Evans, Priscilla. Santa Fe Place Historic District National Register Nomination. Kansas City, MO: 1987.

McAlester, Virginia & Lee. A Field Guide to American Houses. New York City, NY: Alfred A. Knopf, 1984.

1963 Polk's Kansas City, Missouri Directory. Kansas City, MO: R.L. Polk, 1963.

1970 Cole's Directory, Cross Reference Directory, Kansas City, MO. Kansas City, MO: Cole Publications, Inc., 1970.

1980 Cole's Directory, Cross Reference Directory, Kansas City, MO. Kansas City, MO: Cole Publications, Inc., 1980.

MAPS

Tuttle & Pike's Atlas of Kansas City and Vicinity, Edition of 1925. Kansas City, MO: Tuttle and Pike, 1907.

Sanborn Fire Insurance Map, Kansas City, Missouri. 1909 corrected to 1951, Volume 5, Missouri Valley Special Collections, Kansas City Public Library.

Sanborn Fire Insurance Map, Kansas City, Missouri. 1909 corrected to 1963, Volume 5, Missouri Valley Special Collections, Kansas City Public Library.

Section
Number 11 Page 9 Site or District Name Aiken, Austin, Miller & Donahue House

EXHIBITS

EXHIBIT A - Historic Preservation Commission Ordinance

EXHIBIT B - Chapter 88-580 and 88-585 of the Development Code

EXHIBIT C - Rules and Regulations of the Historic Preservation Commission

EXHIBIT D - Affidavit of Publication

EXHIBIT E - Affidavit of Mailing

EXHIBIT F - Staff PowerPoint Presentation

EXHIBIT G - Designation Application

EXHIBIT H – Designation Map

EXHIBIT I - Photographs

EXHIBIT J - Survey Form

EXHIBIT K - Building Permits

EXHIBIT L - 1925 Tuttle & Pike Atlas

EXHIBIT M - 1951 Sanborn Map

EXHIBIT N – 1963 Sanborn Map

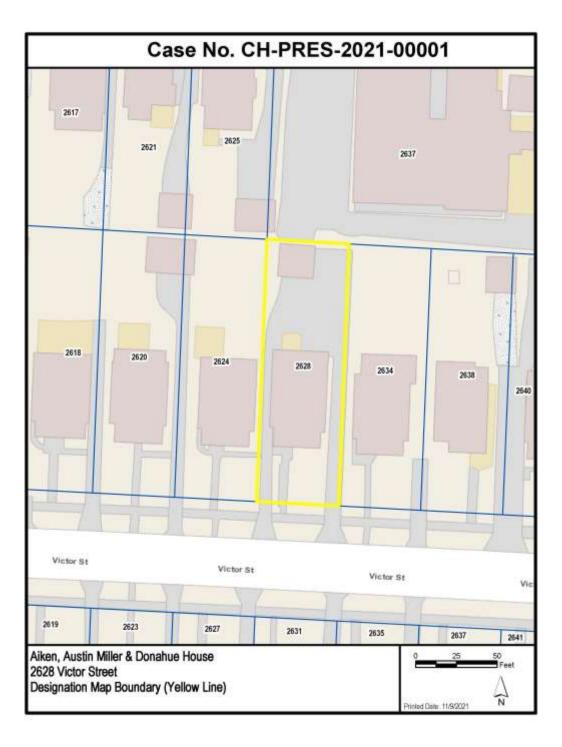
EXHIBIT O – Santa Fe Place Historic District Map

EXHIBIT P – 1940 Tax Assessor Photographs

 Section

 Number
 11
 Page
 10
 Site or District Name
 Aiken, Austin, Miller & Donahue House

EXHIBIT H - Designation Map



Section					
Number	11	Page	11	Site or District Name	Aiken, Austin, Miller & Donahue House

EXHIBIT H – Designation Map



Section Number Aiken, Austin, Miller & Donahue House 11 Page 12 Site or District Name



Section
Number _____ 11 ____ Page __13 ___ Site or District Name ____ Aiken, Austin, Miller & Donahue House



Front and East Facades



Rear (North() and East Façade

Section
Number 11 Page 14 Site or District Name Aiken, Austin, Miller & Donahue House



Rear and East Facades




Rear and West Facades

Section Number 15 Site or District Name Aiken, Austin, Miller & Donahue House Page



West Façade

Section
Number 11 Page 16 Site or District Name Aiken, Austin, Miller & Donahue House



West and Front Facades

Section
Number _____ 11 ___ Page ___17 __ Site or District Name ____ Aiken, Austin, Miller & Donahue House



Interior Foyer


Section
Number 11 Page 18 Site or District Name Aiken, Austin, Miller & Donahue House





Living Room

Section
Number 11 Page 19 Site or District Name Aiken, Austin, Miller & Donahue House



Leaded Glass Window



Dining Room

Section Number Aiken, Austin, Miller & Donahue House Page 20 Site or District Name







Dining Room


Section
Number 11 Page 21 Site or District Name Aiken, Austin, Miller & Donahue House

EXHIBIT I – Photographs

The state of the st

Dining Room

Section
Number 11 Page 22 Site or District Name Aiken, Austin, Miller & Donahue House






Main Bathroom Second Floor

 Section

 Number
 11
 Page
 23
 Site or District Name
 Aiken, Austin, Miller & Donahue House



Section
Number _____ 11 ___ Page ___ 24 __ Site or District Name ____ Aiken, Austin, Miller & Donahue House



Second Floor Sun Room



Section Number Aiken, Austin, Miller & Donahue House Page 25 Site or District Name



Basement



Section
Number _____ 11 ___ Page __26 __ Site or District Name ____ Aiken, Austin, Miller & Donahue House



Basement

 Section

 Number
 11
 Page
 27
 Site or District Name
 Aiken, Austin, Miller & Donahue House





Basement


Section
Number _____ 11 ___ Page __28 __ Site or District Name ____ Aiken, Austin, Miller & Donahue House



3rd Floor



Section
Number _____ 11 ___ Page ___ 29 ___ Site or District Name ____ Aiken, Austin, Miller & Donahue House



3rd Floor



Section
Number _____ 11 ____ Page ___ 30 ___ Site or District Name _____ Aiken, Austin, Miller & Donahue House




Front Porch



Garage (Noncontributing)

 Section

 Number
 11
 Page
 31
 Site or District Name
 Aiken, Austin, Miller & Donahue House



Section					
Number	11	Page	32	Site or District Name	Aiken, Austin, Miller & Donahue House


EXHIBIT J – Survey Form

1 80	4 P	csent Name(s)			
unity		2628 Victor			
Jackson	10110	(Ner Name(s)		1	
1 to shop of Megaliyes storic Kansas City	Foundation				
6 Specific Lucation	-	16 Thomask Casegory Architecture	25 No of Stories 2 1/2	1	
		17 Data(a) or Period	29. Sasameni? Yes No	Jackson	
		1912	30. Foundation Material broker	15	
Kansas City, Mi	rai. Township & Vicinit	Charles and the control of the contr	course rock-faced stone	3	
Sou Plan with North A	Control of the Contro	Shirtwaist 19. Architect of Engineer	31. Wall Construction Stone & Creme	I	
		Unknown	32. Roof Type & Muterial	1	
		20 Contractor or Builder Charles Aiken	gable/asph shingle	1	
2628		21. Original Use, if apparent	Front 2 5ide 2	1	
110	TOR & BRATINI BLVD.	Residence	34. Wast Treatment	7 8292	
	- Davis	Residence	35 Pian Shape rectangular	N	
v Conditiones	UTM	23 Ownership Public I !	36. Changes Addition	183	
.15/366230/432650	0	Private-y-	(Explain Altered : in #42) Moved :	1	
.15/366630/432547	0	if known	37 Condition the man		
.15/365680/432664 .15/365700/432628	5			97	
Table Dept and Adeced		25. Open to Yes 11	St Preservation Yes	1	
O Sale	Structure	Public? NoXX	Underway? No X		
Building X	Object ()	Se core courses carson or ordenitation	39 Endangered? Yes III By What? No I	1	
Register? No.x	Eligible? No 1	27. Other Surveys in Which Included			
Hest Dist ? No.x	14 District Yes		40 Visible from Yes X	1	
	100000000000000000000000000000000000000	1	Public Road? No ::	1	
-		None.	Frontage on Road		
		ANGERG #	25.1 (2011 (2011 1) (2013 (3))		
5 Name of Established C	Important Features	, Maler		-	
Parine Description of redimented gable with the rectangular least oof and broad entray window with his pable and with entrapellar in the rectangular in the rectangul	ith return over ied glass side l ablature. To E, p roof. Three c	front porch. Entrance SW bay flank ights. To W, entresol oriel with i first floor rectangular projecting onsecutive windows in S pedimented d. Carved modillions beneath eaves	Photo		
Parine of Established Control of Sedimented gable with rectangular lead toof and broad entities window with his pable and with entif all roofs.	ith return over ied glass side l ablature. To E, p roof. Three c ablature surrour	front porch. Entrance SW bay flant ights. To W, entresol oriel with a first floor rectangular projecting consecutive windows in S pedimented	Photo		
Parise Description of edimented gable will be rectangular lead oof and broad entity window with his gable and with entity all roofs.	ith return over ied glass side lablature. To E, p roof. Three cablature surrour	front porch. Entrance SW bay flant ights. To W, entresol oriel with a first floor rectangular projecting consecutive windows in S pedimented	Photo		
Parise Description of edimented gable will be rectangular lead oof and broad entity window with his gable and with entity all roofs.	ith return over ied glass side lablature. To E, p roof. Three cablature surrour	front porch. Entrance SW bay flami ights. To W, entresol oriel with a first floor rectangular projecting onsecutive windows in S pedimented d. Carved modillions beneath eaves	Photo	Allower	
Parise Description of edimented gable will be rectangular lead oof and broad entity window with his gable and with entity all roofs.	ith return over ied glass side lablature. To E, p roof. Three cablature surrour	front porch. Entrance SW bay flami ights. To W, entresol oriel with a first floor rectangular projecting onsecutive windows in S pedimented d. Carved modillions beneath eaves	Photo		
The Name of Established Control of Establishe	ith return over ied glass side lablature. To E, p roof. Three cablature surrour	front porch. Entrance SW bay flant ights. To W, entresol oriel with a first floor rectangular projecting onsecutive windows in S pedimented d. Carved modillions beneath eaves ern design Bungalow & Shirtwaist st	tyle houses.		
b Name of Established C 2 Further Description of edimented gable will y rectangular lead oof and broad enti- ay window with hip able and with enti- f all roofs. 3 History and Significant in homogeneous device.	ith return over ied glass side lablature. To E, p roof. Three cablature surrour	front porch. Entrance SW bay flami ights. To W, entresol oriel with a first floor rectangular projecting onsecutive windows in S pedimented d. Carved modillions beneath eaves	tyle houses.	CATHEOUT !	
Further Description of Environment o	ith return over ied glass side lablature. To E, p roof. Three cablature surrour	front porch. Entrance SW bay flant ights. To W, entresol oriel with a first floor rectangular projecting onsecutive windows in S pedimented d. Carved modillions beneath eaves ern design Bungalow & Shirtwaist st	tyle houses.		
b Name of Established Control of edimented gable will be rectangular lead oof and broad entray window with his able and with ents of all roofs. This toy and Significant in homogeneous developments of Environment oncrete driveway in	ith return over ied glass side lablature. To E, proof. Three cablature surrounce elopment of patt when and Outbuildings to W leads to si	front porch. Entrance SW bay flant ights. To W, entresol oriel with i first floor rectangular projecting onsecutive windows in S pedimented d. Carved modillions beneath eaves ern design Bungalow & Shirtwaist st ngle story frame one car garage with	tyle houses.	2011	
Permis of Established Control of Pedimented gable with rectangular lead oof and broad entray window with his pable and with entry all roofs. This tory and Significant in homogeneous development of Environment Concrete driveway to the permit #16576	ith return over ied glass side lablature. To E, o roof. Three cablature surrour elopment of patt	front porch. Entrance SW bay flantights. To W, entresol oriel with if first floor rectangular projecting onsecutive windows in S pedimented d. Carved modillions beneath eaves ern design Bungalow & Shirtwaist stangle story frame one car garage with the story frame one car garage wit	tyle houses.		
Pedimented Capitalished Capital	ith return over ied glass side lablature. To E, o roof. Three cablature surrour slopment of patt before and Outbuildings to W leads to si	front porch. Entrance SW bay flantights. To W, entresol oriel with in first floor rectangular projecting consecutive windows in S pedimented d. Carved modillions beneath eavestern design Bungalow & Shirtwaist standard base and standard from the story frame one car garage with the s	tyle houses. th hip roof. 68. Prepared by SPI Patricia Brown Glene	Annyari	
Pedimented gable with rectangular lead to and broad entry window with his gable and with entry and Supulicant in homogeneous development of Environment of State Permit #16576 wilding Permit #25 (ansas City Direct)	ith return over ied glass side lablature. To E, o roof. Three cablature surrour elopment of patt of the work of th	front porch. Entrance SW bay flantights. To W, entresol oriel with if first floor rectangular projecting onsecutive windows in S pedimented d. Carved modillions beneath eaves ern design Bungalow & Shirtwaist stangle story frame one car garage with the story frame one car garage wit	tyle houses. th hip roof. 68. Prepared by SPI Patricia Brown Glene	2011	

 Section

 Number
 11
 Page
 33
 Site or District Name
 Aiken, Austin, Miller & Donahue House

EXHIBIT J - Survey Form



Section					
Number	11	Page	34	Site or District Name	Aiken, Austin, Miller & Donahue House

EXHIBIT K – Building Permits

Permit No. 29386	
Date 9-17-1912	Permit No. 53334
Location 2628 Victor.	Dute 9-21-1912
	Location 2628 Victor
Appl. No	
REMARKS:	Appl. No.
Dwelling 28ty,	HEMARKS:
28'x 45'	BLD PriVATE GAYAGE
Fr. St. + Stuces Ve. St. Fad.	18x20x15Ty
Wd. Shingles	Fr + STUCCO CONET FND
- reconnected	Shug R.F
	The state of the s
Expires Mars 1-1913	The second secon
Amount -84000,00	Expires 12-15-1912
OWNER CHAS. ATTYCH.	Amount 500
	Owner CHAS AIKEN
Builder (t	Builder of #
Archt.	
	Archi

Address 2628 Victor			Permit Number
Date	Expires		9875 Application Number
May 26, 1964		ce	
100y EV; 2704	May 26, 190	12	Amount
Hiso. soffit	and gutter		700
			Inspector
			Muero
1-4 70 70-1			Data Started
not 29 Hrock	Santa Fe Place		Unkrown
Building Code Safety Requirements Satisfied	PERMITS:		Date Lost Inspection
	Expired Suspended	Concelled	1 1
D A T E	Date		4/17/40
Owner	A particular and a second seco	1 Nava	1
May Const. Co.	by Jane	RS	
Builder			
Architect			
PUBLIC WORKS DEPARTMEN		DISSE BALLO THE	SPECTIONS DIVISION

 Section

 Number
 11
 Page
 35
 Site or District Name
 Aiken, Austin, Miller & Donahue House

EXHIBIT L - 1925 Tuttle Pike Atlas

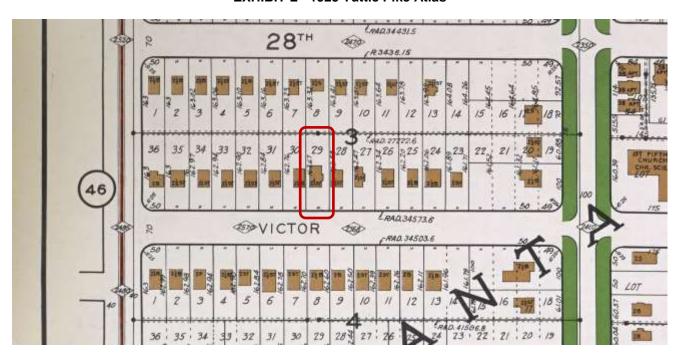


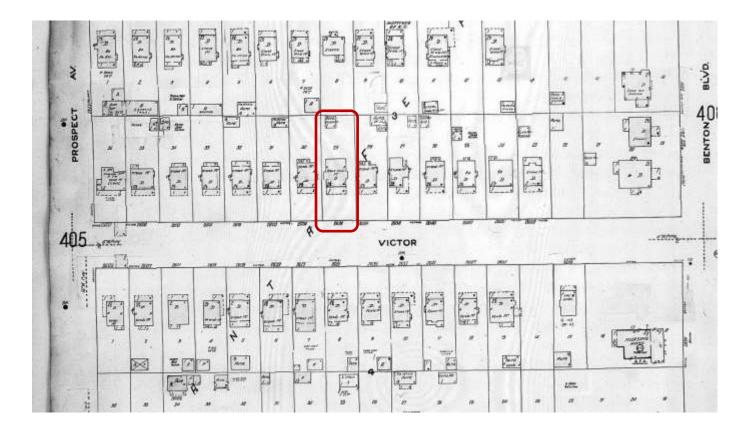
EXHIBIT M - 1951 Sanborn Map



 Section

 Number
 11
 Page
 36
 Site or District Name
 Aiken, Austin, Miller & Donahue House


EXHIBIT N - 1963 Sanborn Map



 Section

 Number
 11
 Page
 37
 Site or District Name
 Aiken, Austin, Miller & Donahue House

EXHIBIT O - Santa Fe Place Historic National Register District Map



Santa Fe Place Historic District Map, 2003

Section					
Number	11	Page	38	Site or District Name	Aiken, Austin, Miller & Donahue House

EXHIBIT O – Santa Fe Place National Register Nomination

MPS Q-82	Form 15 900-e		ONS No. 1024-0018 Expires 10-11-47
	nited States Department of the Interior ational Park Service		For NPS use only
	ational Register of Histori eventory—Nomination Form		date entered
Cor	ntinuation sheet HISTORIC DISTRICT	tem numb	er 4 Page ¹¹
277.	Owens, Ethel C.& Owens, Perry C. 2638 Victor Kansas City, Mo. 64128	289.	Lemons, James M. 2611 Lockridge Kansas City, Mo. 64128
278.	Buckner, Dudley & WF 2634 Victor Kansas City, Mo. 64128	290,	Abdelmalik, Sekou & Adjua 2615 Lockridge Kansas City, Mo. 64128
79.	Austin, Jesse & WF 2628 Victor Kansas City, Mo. 64128	291.	Davis, Earmer M. & James, Latonia 2619 Lockridge Kansas City, Mo. 64128
280.	Byrd, David M. & Vickie L. 2624 Victor Kansas City, Mo. 64128	292.	C.G.R. & Co. c/o Carr, Bertha 2623 Lockridge
281.	Wilson, Jimmie & Mary 2620 Victor Kansas City, Mo. 64128	296.	Kansas City, Mo. 64128 Sweeney, Arthur L. & Thelma 2639 Lockridge Kansas City, Mo. 64128
282.	Gregory, Isac & Gayle K. 2618 Victor Kansas City, Mo. 64128	297.	Pride, Ida Mae 2643 Lockridge Kansas City, Mo. 64128
283.	Urban Homestead Authority 306 E. 12th St. Suite 535 (2614 Victor) Kansas City, Mo. 64106	298.	Cooper, Emmanuel & Carol R. c/o Martin, Edward 2807 E. 24th (2645 Lockridge) Kansas City, Mo. 64128
284.	Harrison, Ruth 2610 Victor Kansas City, Mo. 64128	299.	Little Red Schoolhouse, Inc. 2649 Lockridge
85.	Smith, Rufus C. & Smith, James R. 2606 Victor Kansas City, Mo. 64128	300.	Kansas City, Mo. 64128 St. Augustines Episcopal Church 2732 Benton Blvd. Kansas City, Mo. 64128
286.	SERVICE OF THE SERVIC	301. t)	St. Augustines Episcopal Church 2732 Benton Blvd. (2748 Benton) Kansas City, Mo. 64128 Intrusion
87.	Brown, Ebenezer & Mary c/o Hatcher, Lavonne C. 4221 Hardesty (2603 Lockridge) Kansas City, Mo. 64130	302.	Gross, Isadore & WF 2648 E. 28th St. Kansas City, Mo. 64128
		303.	Dukes, Samuel L. & WF

Section					
Number	11	Page	39	Site or District Name	Aiken, Austin, Miller & Donahue House

EXHIBIT O – Santa Fe Place National Register Nomination


OMB No. 1024-0015 Expires 10-21-07 United States Department of the Interior National Park Service National Register of Historic Places Inventory—Nomination Form THE SANTA PE PLACE Continuation sheet HISTORIC DISTRICT Page 17 Item number 2634 Victor, 1907, Shirtwaist, 2 1/2 story frame and stone residence with 2628 Victor, 1912, Shirtwaist, 2 1/2 story stuccoed frame and stone residence Carved modillions line eaves of principal and porch gable. with gable roof. Shirtwaist, 2 1/2 story frame 24 Victor, c. 1906, bellcast hip roof. 2620 Victor, c. 1904, Shirtweist, 2 1/2 story frame and stone residence with bellcast hip roof. 2618 Victor, William C. Rose Residence, c. 1904, Shirtwaist, 2 1/2 story frame and stone residence with bellcast hip roof. 2614 Victor, c. 1904, Shirtwaist, 2 1/2 story brick and stone residence with 2610 Victor, c. 1904, Shirtwaist, 2 1/2 story frame and stone residence with bellcast hip roof. 285. 2606 Victor, 1909, Shirtwaist, 2 1/2 story frame and stone residence with gable roof. Classical and Stick style detailing embellish facade.
 286. 2600 Victor-2829 Prospect, 1916, Modified Prairie Style, 2 story stuccoed frame and brick residence with shallow hip roof. 2603 Lockridge, c. 1909, Shirtwaist, 2 1/2 story stone and frame structure with gable roof and weatherboard siding.

2607 Lockridge, c. 1910, Shirtwaist, 2 1/2 story stone and frame structure with gable roof and clapboard siding. Front porch enclosed by screens. 2611 Lockridge, R. T. Herrick Residence, Edgar P. Madorie, 1908, Shirtwaist, 2 1/2/ story stone and frame residence with gable roof. Coupled Stick Style brackets located under eaves; jalousie windows enclose porch.

2615 Lockridge, c. 1905, Shirtwaist, 2 1/2 story stone and frame residence with hipped gable roof. Carved modillions accent eaves. 2619 Lockridge, c. 1905, Shirtwaist, 2 1/2 story stone and frame residence with bellcast hip roof. Brackets under eaves. 292. 2623 Lockridge, c. 1906, Shirtwaist, 2 1/2 story stone and frame residence with bellcast hip roof.
296. 2639 Lockridge, 1909, Shirtwaist, 2 1/2 story stone and frame residence with bellcast gable roof. Shallow hip roof over porch with central gablet. 297. 2643 Lockridge, The Elegante, c. 1907, Shirtwaist, 2 1/2 story stone and frame residence with bellcast hip roof. Classical embellishments; traceried and leaded glass. 298. 2645 Lockridge, c. 1907, Shirtwaist, 2 1/2 story stone and frame residence with bellcast hip roof. Embellished roof dormers and leaded glass.
 299. 2649 Lockridge, The Little Red School House, Senneman & Van Trump, architects, 1910, Eclectic, 2 1/2 story brick residence with half timbering and decorative stone detailing. Cross gable roof. 2 story carriage house to west. 300. 2732 Benton Boulevard, J.H. Foresman Residence, 1910, Sammeman, Apt & Van Trump (arch.), Eclectic, 2 1/2 story brick, frame and stucco-residence. Green English tile gable roof. Pergola supported by Doric columns leads from west facade to 1 1/2 story brick carriage house.

Section
Number 11 Page 40 Site or District Name Aiken, Austin, Miller & Donahue House

EXHIBIT P - 1940 Tax Assessor Photographs



1940 Tax Photos



Obstructed Views from Image 10 & 12