

# **CITY PLAN COMMISSION STAFF REPORT**

City of Kansas City, Missouri City Planning & Development Department <u>www.kcmo.gov/cpc</u>

November 15, 2022

## Project Name

1500 Meadow Lake Parkway

## Docket 8.1 & 8.2

## Request

- 8.1 Development Plan case #CD-CPC-2022-00173
- 8.2 Area Plan Amendment case #CD-CPC-2022-00191

## Applicant

Henry Klover Klover Architects 8813 Penrose Lane Unit 400 Lenexa, KS 66219

## Owner

VNA Corporation 1500 Meadow Lake Parkway Kansas City, MO 64114

Location	1500 Meadow Lake Parkway
Area	About 3.63 acres
Zoning	B3-2
Council District	6th
County	Jackson
School District	KCMO 110

## **Surrounding Land Uses**

North: Residential, zoned B3-2 South: Commercial, zoned B3-2 East: Residential, zoned R-2.5 West: Office, zoned B3-2

## Major Street Plan

Meadow Lake Parkway is not identified on the City's Major Street Plan.

## Land Use Plan

The Country Club/Waldo Area Plan recommends Mixed Use Community for this location.

## APPROVAL PROCESS



## **PROJECT TIMELINE**

The application for the subject request was filed on 09/23/2022 No scheduling deviations from 2022 Cycle V have occurred.

## NEIGHBORHOOD AND CIVIC ORGANIZATIONS NOTIFIED

The Neighborhood Association is tied to the subject site.

## **REQUIRED PUBLIC ENGAGEMENT**

Public engagement as required by 88-505-12 does apply to this request. Applicant hosted a meeting on October 18, 2022. A summary of the meeting is attached to the staff report, see Attachment #3.

## **EXISTING CONDITIONS**

The subject property currently has the three-story brick building containing the Visiting Nurse Association building and associated surface parking.

## SUMMARY OF REQUEST + KEY POINTS

The applicant is seeking approval of a development plan for a 4story structure with approximately 6,500 square feet of retail, office, and restaurant space ground level; a parking garage, 220 residential units, and associated amenities.

## **CONTROLLING + RELATED CASES**

CD-CPC-2019-00239 – Rezoning from District R-2.5 to District B3-2 to construct a drive-through restaurant and non-accessory parking on approximately 1.11 acres located at the southeast corner of W. 76<sup>th</sup> Street and State Line Road (Ordinance No. 200235)

CD-CPC-2020-00002 - Development Plan and Preliminary Plat

CD-CPC-2020-00003 – Area Plan Amendment to change the recommended land use from R-2.5 (Residential 2.5) to B3-2 (Community Business 2) to construct a restaurant and non-accessory parking on about 1.11 acres located at the southeast corner of W. 76<sup>th</sup> Street and State Line Road (Resolution No. 200232)

## **PROFESSIONAL STAFF RECOMMENDATION**

Docket # CD-CPC-2022-00173 Approval with Conditions CD-CPC-2022-00191 Approval

#### **PLAN REVIEW**

The 1500 Meadow Lake Parkway development is proposing a mixed-use building with approximately 220 residential units, a 2-level parking garage, and amenities. The developer is also proposing about 6,500 square feet of retail/office/restaurant space on the ground level of the podium floor. There are walk up units proposed along the north side of the building.

The proposal shows 253 parking spaces, 73 long term bicycle parking spaces, and 26 short term bicycle parking spaces. The angled parking located along 76<sup>th</sup> street will be reversed into as required by the department of Public Works, the applicant can seek a waiver through the Transportation and Development Committee (TDC) meeting to this requirement. If the waiver is granted staff, is requesting that the angle of the parking spaces be changed to allow for cars using the parking spots to reverse directly into the closest traffic lane instead of traversing through an additional lane of traffic to the opposite direction.

Access to the structure is provided off State Line Road and Meadow Lake Parkway. Internal circulation has been included in the plans showing safe and efficient circulation. The applicant is proposing sufficient landscaping throughout the plan. There is a landscape buffer along the southern portion of the subject property which will help shield the proposed parking for the commercial/retail uses.

The Country Club/Waldo Area Plan was amended in 2020 to allow for a drive through restaurant and nonaccessory parking, the restaurant was never constructed. An area plan amendment is required when the area plan recommends a more intense land use that what is being proposed. The area plan amendment is required due to the proposed development being a less intense use than the existing Commercial use. The area plan amendment will also ensure all the lots within the development are the located within the same area designation.

#### PLAN ANALYSIS

\*indicates adjustment/deviation

Standards	Applicability	Meets	More Information
Lot and Building Standards (88-120)	Yes	Yes	
Parkland Dedication (88-408)	Yes	Yes	
Parking and Loading	Yes	Yes	
Standards (88-420)			
Landscape and Screening Standards (88-425)	Yes	Yes	
Outdoor Lighting Standards (88-430)	Yes	Yes	
Sign Standards (88-445)	Yes	Yes, subject to conditions	

Pedestrian Standards (88-450)	Yes	Yes	
	105	105	

## SPECIFIC REVIEW CRITERIA

### Development Plans, Project Plan, or Site Plan (88-516-05)

In order to be approved, a development plan, project plan, or site plan must comply with all of the following criteria:

A. The plan must comply with all standards of the Zoning and Development Code and all other applicable city ordinances and policies;

The plan complies with the standards of the Zoning and Development Code and with the approval of the Area Plan Amendment will comply with the Country Club/Waldo Area Plan.

As stated previously, the Country Club/Waldo Area Plan was amended in 2020 to allow for a commercial land use. The development at the time was never completed. The area plan must be amended again to match the zoning located on the southern portion of the subject property. The Area Plan is being amended so that the northern 5 lots are changed to Mixed-Use Community. Mixed-Use Community is intended to accommodate community serving retail sales or sales uses and should include a mix of business and residential uses.

### B. The proposed use must be allowed in the district in which it is located;

The proposed use is allowed in the zoning district, the subject property was rezoned (Ordinance No. 200235) from District R-2.5 to District B3-2.

- C. Vehicular ingress and egress to and from the site, and circulation within the site must provide for safe, efficient, and convenient movement of traffic not only within the site but on adjacent roadways; Vehicular ingress and egress to and from the site provide for safe, efficient, and convenient movement of traffic. The applicant is seeking a waiver from the TDR to allow for the parking spots on the north to be pull in spots and not reverse spots.
- D. The plan must provide for safe, efficient, and convenient non-motorized travel opportunities, being pedestrian and bicycle movement, on the subject site;

The plan provides safe, efficient, and convenient pedestrian and bicycle movement throughout the site and to connecting uses. The applicant is keeping the sidewalk connecting the use to the west and shows crosswalks for pedestrian safety.

E. The plan must provide for adequate utilities based on City standards for the particular development proposed.

The plan will have adequate utilities based on City standards.

F. The location, orientation, and architectural features, including design and material, of buildings and other structures on the site must be designed to be compatible with adjacent properties.

The location, orientation, and architectural features of the building are compatible with adjacent properties. The design of the building matches the existing building to the west and the adjacent residential lots.

G. Landscaping, berms, fences, and/or walls must be provided to buffer the site from undesirable views, noises, lighting, or other off-site negative influences and to buffer adjacent properties from negative influences that may be created by the plan.

The applicant has provided sufficient landscaping to meet the Zoning and Development Code. The development has also provided a lighting plan, showing compliance with the Code, with no possibility of spillover lighting over to the residential lots.

H. The design of streets, drives, and parking areas within the project should result in a minimum of area devoted to asphalt or other impervious surfaces consistent with the needs of the project and city code requirements.

The plan shows a below grade and at grade parking garage beneath the mixed-use building therefore minimizing the area devoted to asphalt. The plan does show parking in the front of the building, while not ideal, the subject property is not located on a boulevard and therefore does not have standards regarding placement of parking areas. The parking area in the front of the building is also well designed to include the fire access and surrounded by landscaping.

 The plan must identify trees to be removed and trees to be preserved during the development of the subject property with the goal of saving trees that are not required to be removed for the development of the property.

There are minimal trees on the subject property.

### ATTACHMENTS

- 1. Conditions Report
- 2. Applicants Submittal, docket item 8.2 is included as Exhibit #2
- 3. Public Engagement Materials

## **PROFESSIONAL STAFF RECOMMENDATION**

City staff recommends Approval with Conditions as stated in the conditions report.

Respectfully Submitted,

Louisa Chamb

Larisa Chambi, AICP Lead Planner



## **Plan Conditions**

Report Date: November 10, 2022 Case Number: CD-CPC-2022-00173 Project: 1500 Meadow Lake

Condition(s) by City Planning and Development Department. Contact Larisa Chambi at (816)513-8822 / Larisa.Chambi@kcmo.org with questions.

- 1. The developer shall submit an affidavit, completed by a landscape architect licensed in the State of Missouri, verifying that all landscaping required of the approved plan has been installed in accordance with the plan and is healthy prior to Certificate of Occupancy.
- 2. That the developer shall submit an affidavit, prepared by an engineer licensed in the State of Missouri, verifying that all outdoor lighting has been installed in accordance with approved plans and that lighting levels do not exceed that shown on the approved lighting plan at the property lines prior to Certificate of Occupancy.
- 3. Signage has not been reviewed with this submittal, all signage shall conform to 88-445 and shall require a sign permit prior to installation.
- 4. The developer shall submit an affidavit, completed by a landscape architect licensed in the State of Missouri, verifying that street trees have been installed in accordance with the approved street tree planting plan and are healthy prior to Certificate of Occupancy.
- 5. Should a waiver be granted through the Transportation and Development Committee on November 14, 2022 regarding the reverse entry parking spaces along the north of the lot, the applicant shall submit revised plans showing updated angles for the proposed parking spaces prior to ordinance request.

*Condition(s) by City Planning and Development Department. Contact Terry Thomas at / Terry.A.Thomas@kcmo.org with questions.* 

- 6. The developer must integrate into the existing street light system any relocated existing street lights within the street right-of-way impacted by the new drive or approach entrances as required by the Land Development Division, and the relocated lights must comply with all adopted lighting standards.
- 7. The developer must obtain the executed and recorded city approved grading, temporary construction, drainage/sewer, or any other necessary easements from the abutting property owner(s) that may be required prior to submitting any public improvements crossing properties not controlled by the developer and include said document(s) within the public improvement applications submitted for permitting
- 8. The developer shall submit an analysis to verify adequate capacity of the existing sewer system as required by the Land Development Division prior to issuance of a building permit to connect private system to the public sewer main and depending on adequacy of the receiving system, make other improvements may be required.
- 9. The developer must petition for the vacation of sanitary sewer easement as shown on the development plan and relocate sewers as required by the Departments of Water Services, the Land Development Division, and Development Services prior to recording of the final plat.
- 10. The developer shall submit construction plans in compliance with adopted standards for all improvements required by the traffic study approved by the Public Works Department, and shall secure permits for those improvements as required by the Land Development Division, prior to recording the plat.
- 11. The developer shall submit verification of vertical and horizontal sight distance for the drive connection to public right-of-way to the Land Development Division and make improvements to ensure local jurisdiction and/or minimum AASHTO adequate sight distance standards are met, prior to issuance of any certificate of occupancy.
- 12. The developer shall submit plans to Land Development Division and obtain permits to construct sidewalks along the platted frontage, and to a tie-in point with the existing sidewalks and construct associated ADA ramps at the proposed entrance drives as necessary for the type of drive approach.

#### *Condition(s) by City Planning and Development Department. Contact Terry Thomas at / Terry.A.Thomas@kcmo.org with questions.*

- 13. The developer provide acceptable easement and secure permits to relocated sanitary sewers out from under proposed buildings and structures, etc., while continuing to ensure individual service is provided to all proposed lots as required by Land Development Division prior to recording the plat or issuance of a building permit, whichever occurs first.
- 14. Please note that any proposed on-street parking shall be approved by the Public Works Department prior to the issuance of a permit from Land Development for construction. Requests for on-street parking require review by Public Works staff during the plan review process.
- 15. The developer shall cause the area to be platted and processed in accordance with Chapter 88, Code of Ordinances of the City of Kansas City, Missouri, as amended, commonly known as the Development Regulations.
- 16. The developer shall submit a letter to the Land Development Division from a Licensed Civil Engineer, Licensed Architect, or Licensed Landscape Architect, who is registered in the State of Missouri, that identifies sidewalks, curbs, and gutters in disrepair as defined by Public Works Department's "OUT OF REPAIR CRITERIA FOR SIDEWALK, DRIVEWAY AND CURB revised 11/5/2013" and based on compliance with Chapters 56 and 64 of the Code of Ordinances for the sidewalks, curbs, and gutters where said letter shall identify the quantity and location of sidewalks, curbs, gutters that need to be constructed, repaired, or reconstructed to remedy deficiencies and/or to remove existing approaches no longer needed by this project. The developer shall secure permits to repair or reconstruct the identified sidewalks, curbs, and gutters as necessary along all development street frontages as required by the Land Development Division and prior to issuance of any certificate of occupancy permits including temporary certificate occupancy permits.
- 17. The developer shall submit a Storm Drainage analysis from a Missouri-licensed civil engineer to the Land Development Division evaluating proposed improvements and impact to drainage conditions. Since this project is within a "Combined Sewer Overflow" (CSO) district, the project shall be designed to retain rainfall of 1.5 inch depth over the entire site to simulate natural runoff conditions and reduce small storm discharge to the combined sewer system. Manage the 10-year storm and 100-year storm per currently adopted APWA standards. The analysis shall be submitted, and the developer shall secure permits to construct any improvements required by the Land Development Division prior to recording the plat.
- 18. The owner/developer must submit plans for grading, siltation, and erosion control to Land Development Division for review and acceptance, and secure a Site Disturbance permit for any proposed disturbance area equal to one acre or more prior to beginning any construction activities.

Condition(s) by Fire Department. Contact Michael Schroeder at (816) 513-4604 / michael.schroeder@kcmo.org with questions.

- 19. The project shall meet the fire flow requirements as set forth in Appendix B of the International Fire Code 2018. (IFC-2018 § 507.1)
- 20. New buildings shall have approved radio coverage for emergency responders within the building based on the existing coverage levels of the public safety communication systems utilized by the jurisdiction, measured at the exterior of the building. This section shall not require improvement of the existing public safety communication systems. (IFC 2018 510.1) and (NFPA1221)
- 21. Buildings equipped with a fire standpipe system shall have an operable fire hydrant within 100 feet of the Fire Department Connection (FDC). (IFC2018 § 507.5.1.1)
- 22. Fire hydrant distribution shall follow IFC-2018 Table C102.1

Fire hydrants shall be installed and operable prior to the arrival of any combustible building materials onto the site. (IFC-2018 § 501.4 and 3312.1; NFPA -2013 § 8.7.2)

- 23. A required fire department access roads shall be an all weather surface. (IFC-2012: § 503.2.3) Fire Department access roads shall be provided prior to construction/demolition projects begin. (IFC-2018 § 501.4 and 3310.1; NFPA 241-2013 § 7.5.5) The required fire department access roads shall designed to support a fire apparatus with gross axle weight of 85,000 pounds (IFC-2018: § 503.2.3) and shall provide fire lane signage on fire access drives.
- 24. Aerial Fire Apparatus access roads shall be provided for any building that is 30 feet in height or greater. Aerial Fire Apparatus Roads are a minimum 26 feet wide, at least 15 feet away from the building but not more than 30 feet from the structure. (IFC-2018 § D105).
- 25. Dead end fire department access road(s) in excess of 150 feet shall be provided with an approved turn around feature (i.e., cul-de-sac, hammerhead). Dead-end streets in excess of 150 feet in length resulting from a "phased" project shall provide an approved temporary turn around feature (i.e., cul-de-sac, hammerhead). (IFC-2018: § 503.2.5)

Condition(s) by Parks & Recreation. Contact Justin Peterson at (816) 513-7599 / Justin.Peterson@kcmo.org with questions.

#### Condition(s) by Parks & Recreation. Contact Justin Peterson at (816) 513-7599 / Justin.Peterson@kcmo.org with questions.

- 26. The developer is responsible for dedication of parkland, private open space in lieu of parkland, or payment of cash-in-lieu of either form of dedication, or any combination thereof in accordance with 88-408. Should the developer choose to pay cash-in-lieu of dedicating all or a portion of the required area, the amount due shall be based upon the (2022) acquisition rate of (\$64,220.18) per acre. This requirement shall be satisfied prior to certificate of occupancy.
- 27. The developer shall submit a streetscape plan with street tree planting plan per 88-425-03 for approval by the Parks & Recreation Department's Forestry Division prior to beginning work in the public right-of-way

Condition(s) by Public Works Department. Contact Jeffrey Bryan at (816) 513-9865 / Jeffrey.Bryan@kcmo.org with questions.

28. Please send plans to Monica Kearney at Monica.Kearney@kcmo.org for review of the proposed on-street parking shown on 76th Street.

Condition(s) by Water Services Department. Contact Heather Massey at (816) 513-2111 / heather.massey@kcmo.org with questions.

- 29. The developer shall have a water flow test done to ensure there is adequate water pressure to serve the development. South of River contact – Sean Allen - 816-513-0318 North of River contact Pedro Colato – 816-513-4892
- 30. Branch service lines one-and-one-half inches and larger in diameter for domestic water services or fire protection lines shall be connected to the main by cutting in a minimum 6" branch service tee, installing three gate valves, and two solid sleeves on the main. Line valves on the main shall be the same nominal size as the main.
- 31. The developer shall ensure that water and fire service lines should meet current Water Services Department Rules and Regulations. Prior to C of O. https://www.kcwater.us/wp-content/uploads/2022/05/2022-Rules-and-Regulations-for-Water-Service-Lines-Final.pdf

NW

SITE DATA	Existing	Proposed	Deviation Requested?	Approved
Zoning	B3-2	B3-2		
Gross Land Area				
in square feet	145,372.63	145,372.63		
in acres	3.34	3.34		
<b>Right-of-way Dedication</b>	N/A			
in square feet				
in acres				
Net Land Area				
in square feet	145,372.63	145,372.63		
in acres	3.34	3.34		
Building Area (sq. ft.)	54,693 S.F.	268,039 S.F.		
Floor Area Ratio	.38	1.84		
Residential Use Info				
Total Dwelling Units	N/A	220		
Detached House	N/A			
Zero lot line House	N/A			
Cottage House	N/A			
Semi-attached House	N/A			
Townhouse	N/A			
Two-unit House	N/A			
Multi-unit House	N/A			
Colonnade	N/A			
Multiplex	N/A			
Multi-unit Building	N/A	220		

BUILDING DATA	Required	Proposed	Deviation Requested?	Approved
Rear Setback	N/A	25'		
Front Setback	N/A	30'		
Side Setback	N/A	20'		
Side Setback (abutting street)	N/A	30'		
Height	50'	<i>45'–50'</i>		

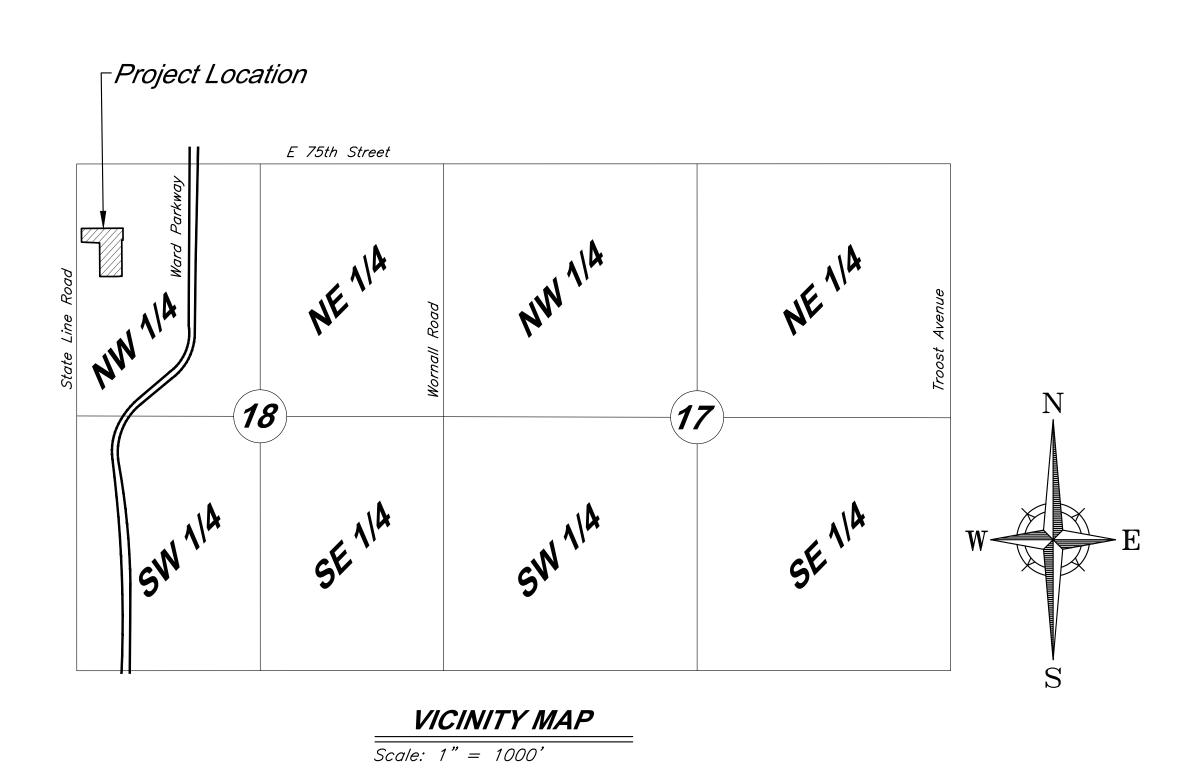
88-420 – PARKING	Vehicle Spaces		Bike Spaces		Alternatives Proposed? (See
	Required	Proposed	Required	Proposed	88-420-16)
Proposed Use(s) List All Proposed Uses Total	220	253	LONG/SHORT 73 26	LONG/SHORT 73 26	

# FLOOD ZONE DESIGNATION

Project site is located in Other Flood Area Zone X, areas determined to be outside the 0.2% annual chance floodplain, per FEMA Map number 29095C0376G, dated January 20, 2017.

# UTILITY COMPANIES





A replat of part of Lot A and Lots 1, 2, 3, 4 and 5 of Meadow Lakes, a subdivision in the City of Kansas City, Jackson County, Missouri.

INDEX	OF	SHEE	<i><b>TS</b></i>

Sht. No.	Description
C1	Title Sheet
C2	Existing Conditions
<i>C3</i>	General Layout
<i>C4</i>	Grading Plan
C5	Utility Plan
L1	Landscape Plan
L2	Landscape Details
A100	Floor Plans
A200	Elevations
A210	Colored Elevations
E101	Photometric Plan

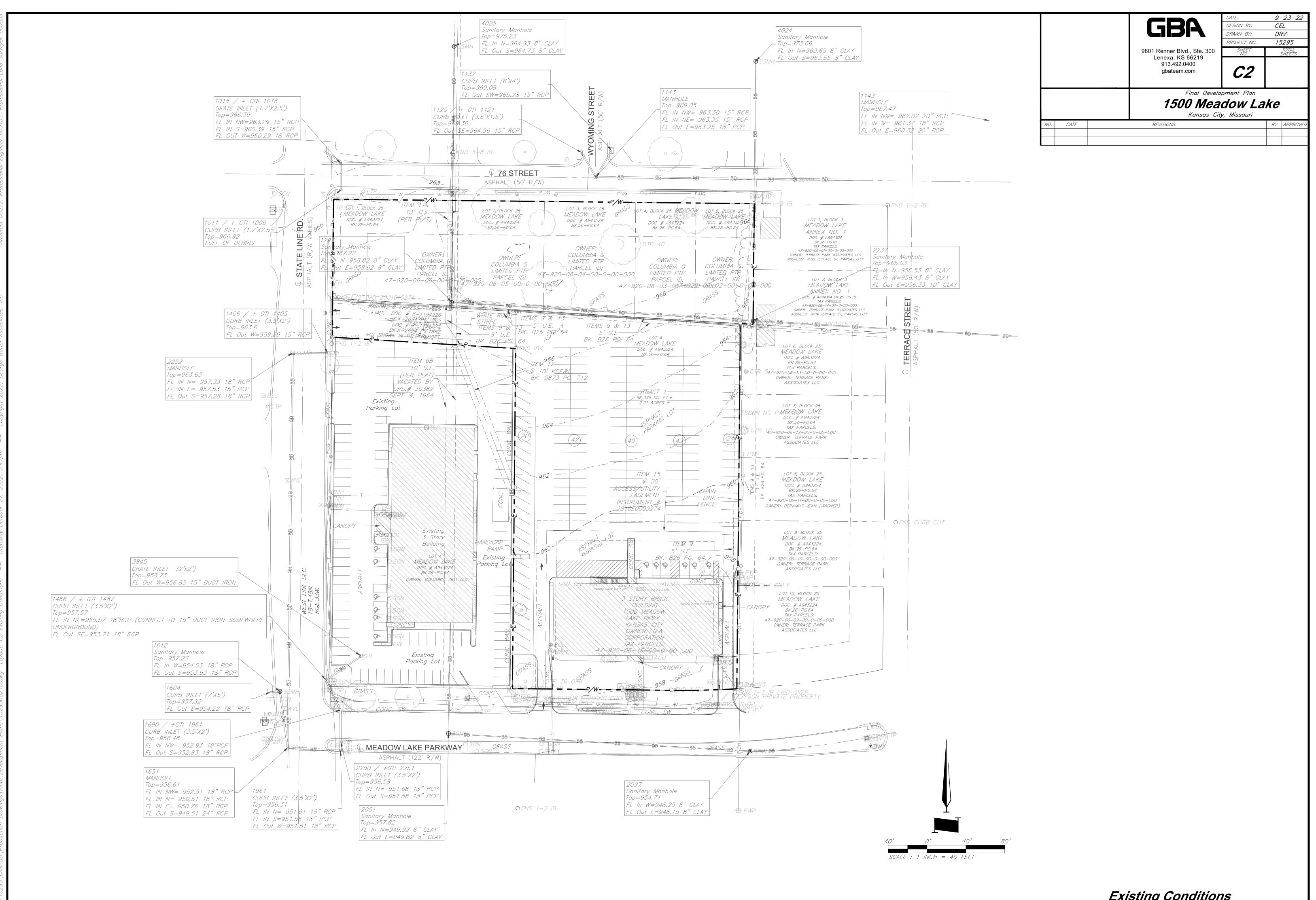
PREPARED & SUBMITTED BY: GEORGE BUTLER ASSOCIATES, INC. 9801 RENNER BOULEVARD LENEXA, KANSAS 66219–9745

Project Engineer:

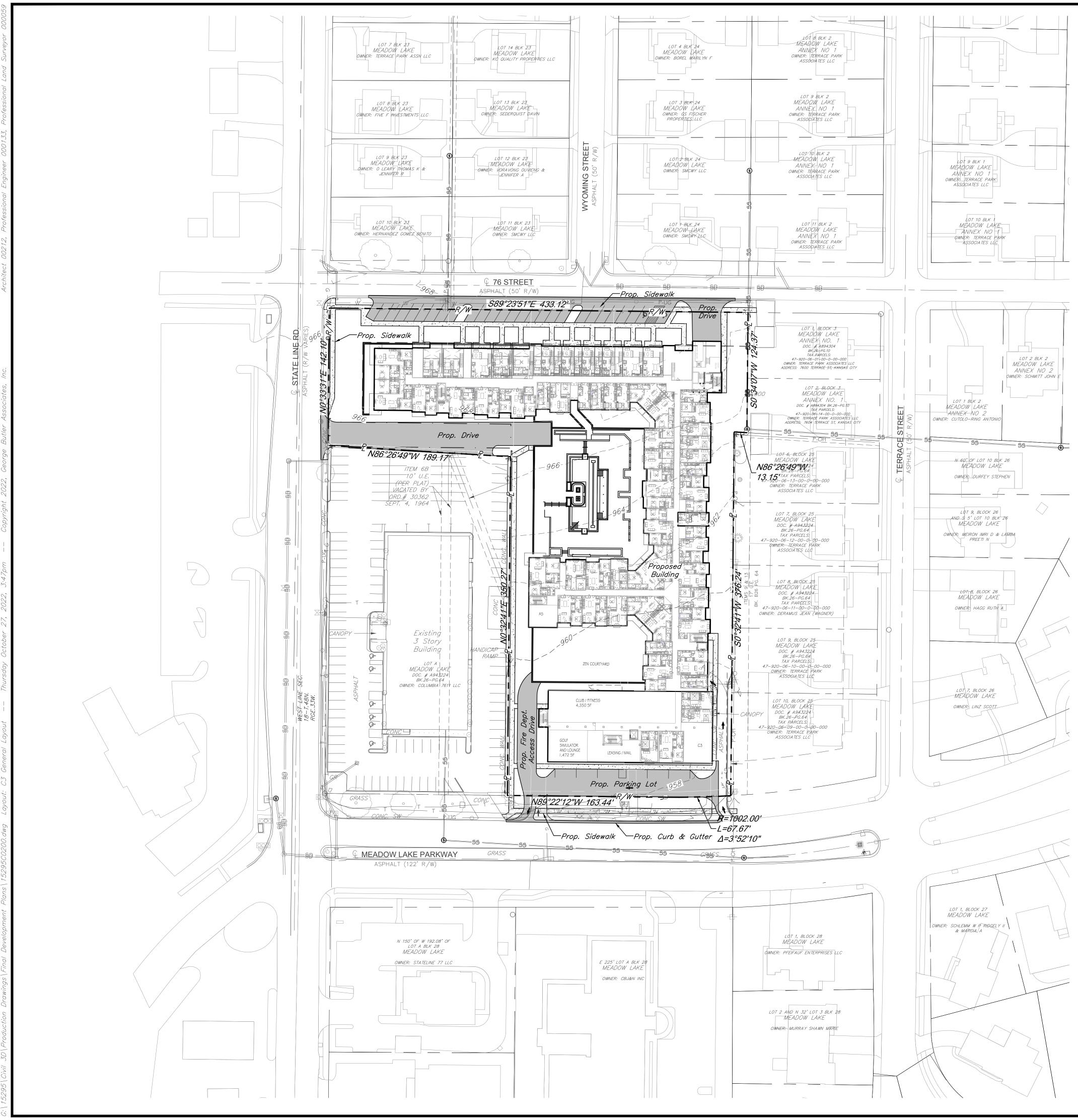
Date:

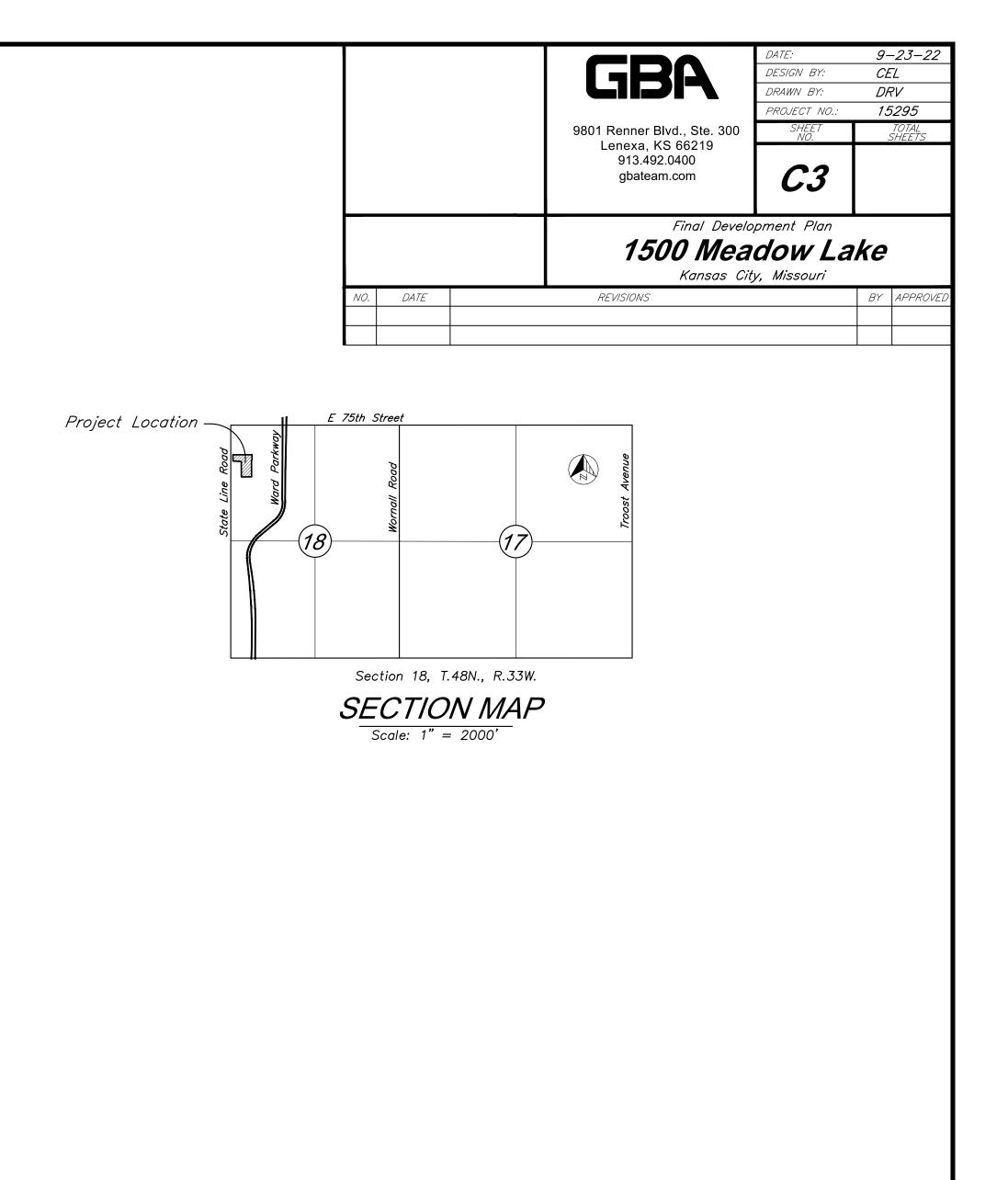


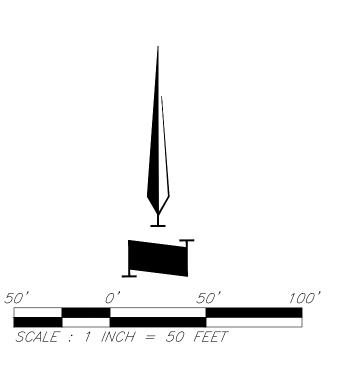
9801 Renner Boulevard Lenexa, Kansas 66219 9 1 3 . 4 9 2 . 0 4 0 0 www.gbateam.com



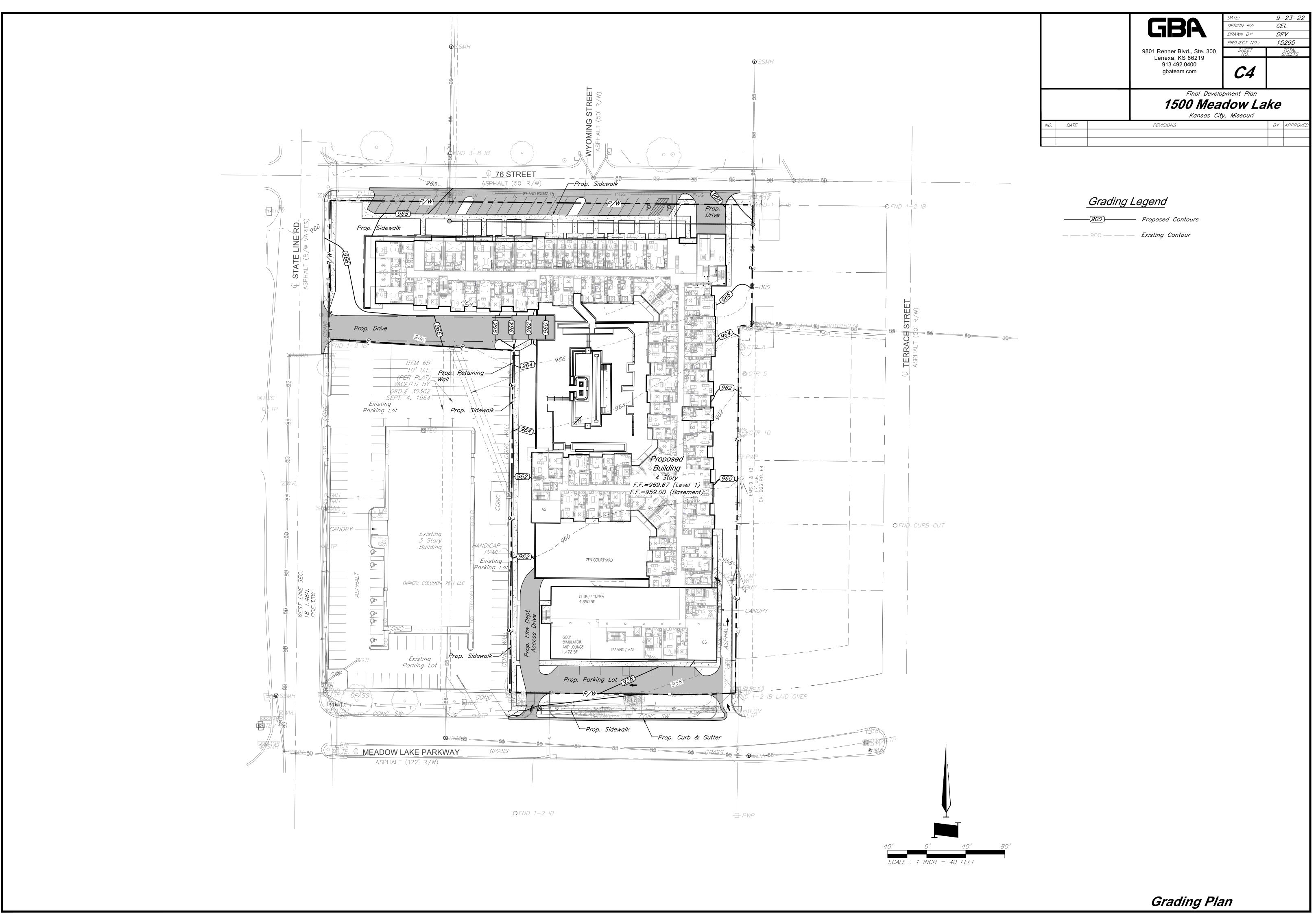
Existing Conditions

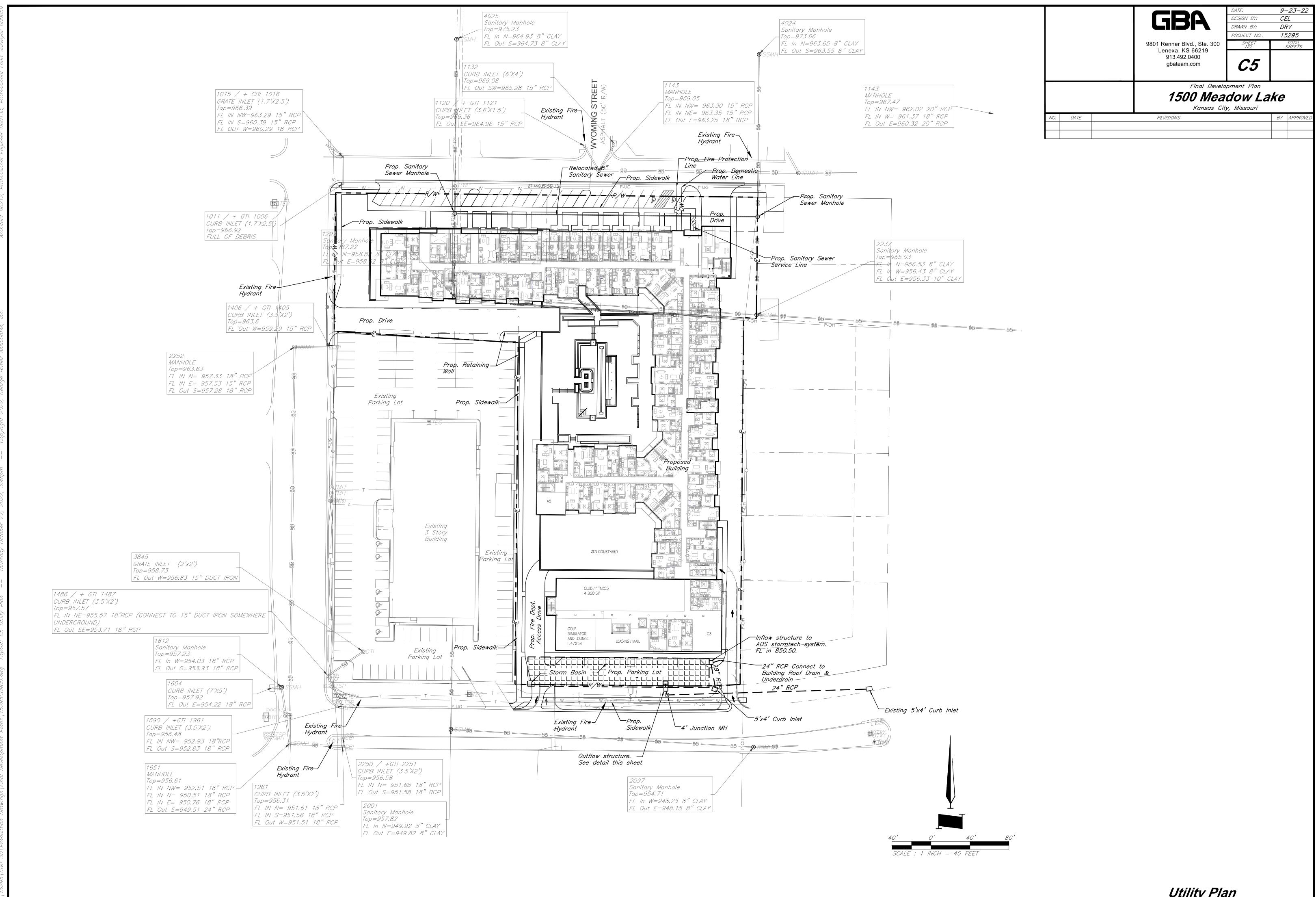




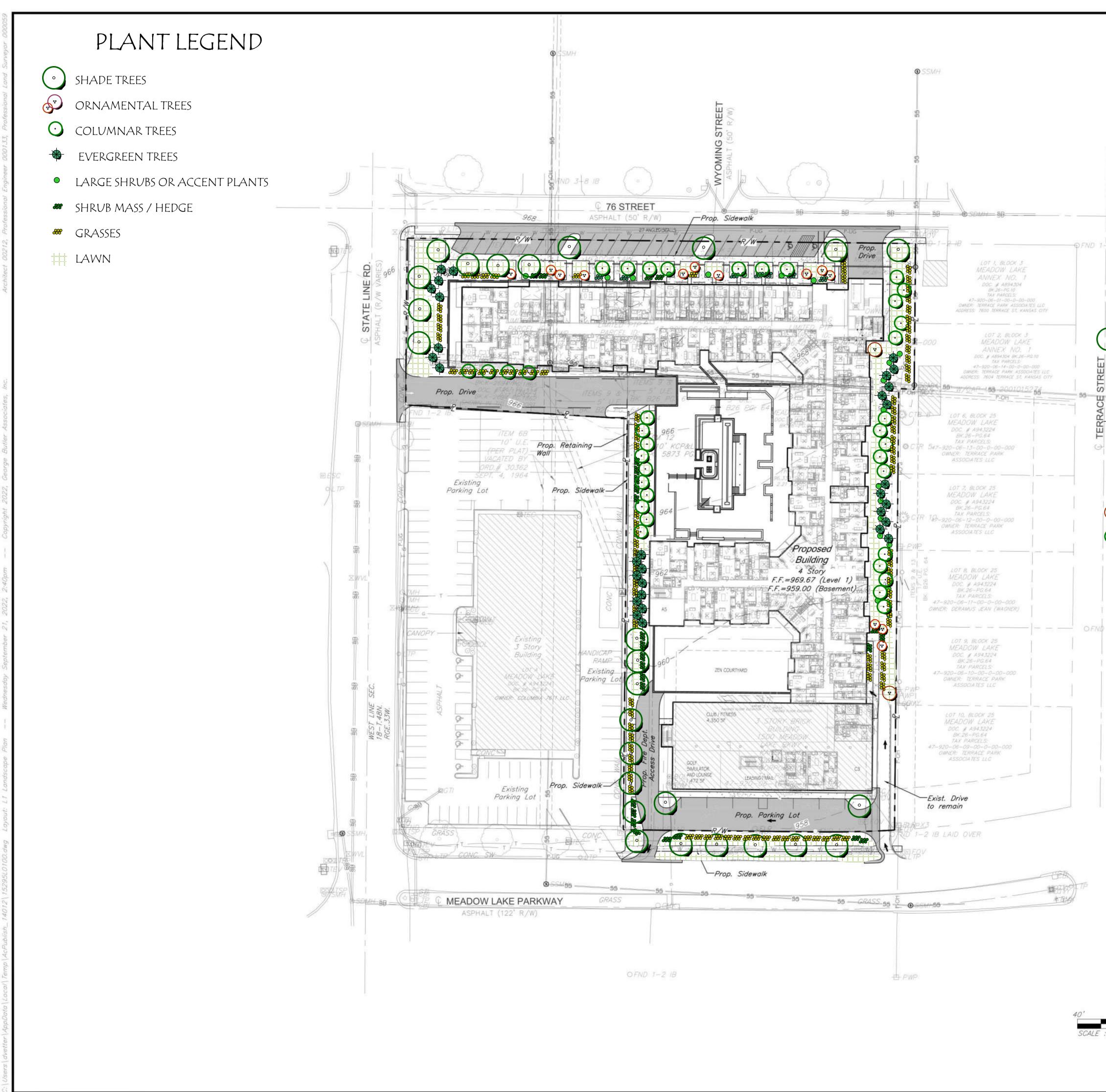


General Layout





Utility Plan



		1500	219 al Developn	low Lake
		vdk urban davian u	ommunity & Tow menity & Park De /ayne L Kirchhoff 437 Flint, Overla	9.22.22 esign, LLC n Planning   Urban Revitalization isign   Landscape Architecture AICP nd Park, KS 66210 urbandesign@gmail.com
SYMBOL QUA	N. COMMON NAME	PLANT LIST BOTANICAL NAME	MIN. SIZE	NOTES
SHADE TREES 26 DAK BDC PC PT SM RM IN IN LIN ELM EVERGREEN TREES 31	OVERCUP OAK SWAMP WHITE OAK BUR OAK CHINKAPIN OAK SHUMARD OAK SHINGLE OAK BALDCYPRESS POND CYPRESS LONDON PLANETREE SUGAR MAPLE REDPOINTE MAPLE LITTLELEAF LINDEN SILVER LINDEN ELM	QUERCUS LYRATA QUERCUS BICOLOR QUERCUS MACROCARPA QUERCUS MUELENBERGII QUERCUS SHUMARDII QUERCUS SHUMARDII QUERCUS IMBRICARIA TAXODIUM DISTICHUM 'SHAWNEE BRAVE' TAXODIUM ASCENDENS PLATANUS ACERIFOLIA 'EXCLAMATION' ACER SACCHARUM 'AUTUMN SPLENDOR' , 'CADDO', 'JOHN PAIR' ACER RUBRUM 'REDPOINTE', 'RED SUNSET', 'BRANDYWINE' TILIA CORDATA ' GREENSPIRE, 'GLENLEVEN' TILIA CORDATA ' GREENSPIRE, 'GLENLEVEN' TILIA TOMENTOSA 'GREEN MOUNTAIN' , STERLING ULMUS 'PRINCETON', 'PATRIOT, 'FRONTIER' , 'TRIUMPH'	2-2.5" CAL. 2-2.5" CAL. 2-2.5" CAL. 2-2.5" CAL. 2-2.5" CAL. 2-2.5" CAL. 2-2.5" CAL 2-2.5" CAL 2-2.5" CAL. 2-2.5" CAL. 2-2.5" CAL. 2-2.5" CAL. 2-2.5" CAL. 2-2.5" CAL. 2-2.5" CAL. 2-2.5" CAL.	
BAC GGA ISP SP VP <b>PRNAMENTAL TREES</b>	BLUE ATLAS CEDAR EASTERN REDCEDAR GREEN GIANT ARBORVITAE NORWAY SPRUCE SERBIAN SPRUCE WHITE PINE	CEDRUS ATLANTICA 'GLAUCA' JUNIPERUS VIRGINIA 'CANAERT' OR COLLECTED NATIVE THUJA PLICATA 'GREEN GIANT' PICEA ABIES PICEA OMORIKA PINUS STROBUS	6-7' HT. 6-7' HT. 6'-7' HT. 6-7' HT. 6-7' HT. 6-7' HT.	
MALL ORN TREES 13 D B MAG M CRAB ARGE ORN. TREES 2	FLOWERING DOGWOOD SERVICEBERRY MAGNOLIA AMUR MAPLE CRABAPPLE	CORNUS FLORIDA AMELANCHIER GRANDIFLORA'AUTUMN BRILLIANCE" MAGNOLIA 'SWEET BAY—MOONGLOW' OR 'WHITE ROSE' ACER GINNALA 'FLAME' MALUS 'ROYAL RAINDROP' OR 'SPRING SNOW'	6-8' HT. MULTI-S 6-8' HT. MULTI-S 6-8' HT. MULTI-S 6-8' MULTI-STEM 6-8' MULTI-STEM	STEM STEM
RDB GRT RB COLUMNAR TREES 37 CEO CHB CPC PSG COL JUN	REDBUD GOLDEN RAINTREE RIVER BIRCH COLUMNAR ENGLISH OAK COLUMNAR HORNBEAM COLUMNAR POND CYPRESS PRINCETON SENTRY GINGKO COLUMNAR JUNIPERS	CERCIS CANADENSIS KOELREUTERIA PANICULATA BETULA NIGRA 'HERITAGE' QUERCUS ROBUR 'CRIMSON SPIRE', 'REGAL PRINCE' OR 'KINDRED SPIRIT' CARPINUS BETULUS 'FRANS FONTAINE' TAXODIUM ASCENDENS 'FRAIRIE SENTINEL' GINGKO BILOBA 'PRINCETON SENTRY' JUNIPERUS CHINENSIS 'HETZI COLUMNARIS' OR VIRGINIANA 'TAYLOR'	6-8' MULTI-STEM 2" CAL. 6-8' MULTI-STEM 1.75"-2" CAL. 1.75"-2" CAL. 1.75"-2" CAL. 1.75"-2" CAL. 6-7' HT.	
ELOWERING / DECIDUOUS MEDIUM SHRUBS AR LSM BB BMS SLS SJW DL SP HYD MED T LARGE SHRUBS 18 HYD LG SMS STS RTD //B	CHOKEBERRY BURNING BUSH BLUE MIST SPIRAEA GRO LOW SUMAC ST. JOHN'S WORT DWARF LILAC SPIREA HYDRANGEA LITTLE LIME ITEA (SWEETSPIRE) HYDRANGEA SMOOTH SUMAC STAGHORN SUMAC RED TWIG DOGWOOD VIBURNUM	ARONIA MELANOCARPA 'LOW SCAPE MOUND' EUONYMUS ALATUS COMPACTA CARYOPTERIS X CLANDONENSIS "DARK KNIGHT', BEYOND MIDNIGHT' SUNSHINE BLUE' RHUS AROMATICA 'GRO LOW' HYPERICUM FRONDOSUM 'SUNBURST', 'SUNNY BLVD' OR BLUE VELVET' SYRINGA MEYERI 'BLOOMERANG', 'PALIBAN' SPIRAEA X BUMALDA 'ANTHONY WATERER' OR JAPONICA 'NEON FLASH' HYDRANGEA PANICULATA 'LITTLE LIME' OR 'LITTLE QUICK FIRE' ITEA 'HENRY'S GARNET' HYDRANGEA PANICULATA 'QUICK FIRE' OR 'SNOW MOUNTAIIN' RHUS GLABRA RHUS TYPHINA 'CUTLEAF' ; OR 'TIGER EYE' CORNUS ALBA 'RED GNOME' OR 'IVORY HALO' VIBURNUM RHYTIDOPHYLIODES 'ALLEGHENY' OR 'PRAGUE' OR 'CARLESII'	#3 CONTAINER #3 CONTAINER	FULL SUN 24" HT FULL SUN 2'-3' HT FULL SUN / PART SHADE FULL SUN / PART SHADE FULL SUN / LIGHT SHADE FULL SUN / PART SHADE
ILH Vergreen Shrubs 198 Mall Evergreen Shru RJ W SM J J Iedium Evergreen Shr	BROADMOOR JUNIPER BOXWOOD - SMALL HUGHES JUNIPER ANDORRA JUNIPER UBS	HYDRANGEA QUERCIFOLIA 'ALICE' OR 'SNOW QUEEN' JUNIPERUS SABINA 'BROADMOOR'' BUXUS JAPONICA 'BABY GEM' JUNIPERUS HORIZONTALIS 'HUGHES' JUNIPERUS HORIZONTALIS PLUMOSA COMPACTA OR 'YOUNGSTOWN'	#3 CONTAINER #3 CONTAINER #3 CONTAINER #3 CONTAINER #3 CONTAINER	FULL SUN (2'-3' HT.) SUN PART SHADE (3'X3') FULL SUN (12" HT.) FULL SUN (12"-18" HT.)
//P /EW SW ARGE EVERGREEN SHRI GGJ IY DDAMENTAL ODASS, 57/	SEA GREEN JUNIPER HICK'S YEW	PINUS MUGO MUGHUS TAXUS MEDIA 'WARDII' BUXUS KOREANA 'GREEN VELVET' OR GREEN GEM' JUNIPERUS CHINENSIS 'SEA GREEN' TAXUS MEDIA 'HICKSII'	#3 CONTAINER #3 CONTAINER #3 CONTAINER #3 CONTAINER #5 CONTAINER	FULL SUN FULL SUN / PART SHADE FULL SUN / PART SHADE FULL SUN (4'-6' HT) FULL SUN / PART SHADE
DRNAMENTAL GRASS 576 MALL ORN GRASS DS G MG	PRAIRIE DROPSEED BLUE GRAMA DWARF MAIDEN GRASS BLUE ARROWS RUSH	SPOROBOLUS HETEROLEPIS BOUTELOUA GRACILLIS 'BLONDE AMBITION' MISCANTHUS SINENSIS 'LITTLE KITTEN' JUNCUS INFLEXUS 'BLUE ARROWS'	#1 CONTAINER #1 CONTAINER #1 CONTAINER #1 CONTAINER #1 CONTAINER	

NOTE: FINAL PLANT SELECTION TO BE WITHIN CATEGORIES ABOVE.

SCALE : 1 INCH = 40 FEET

Landscape Plan

# LANDSCAPE NOTES

1. ALL PLANT MATERIAL SHALL BE FIRST CLASS REPRESENTATIVES OF SPECIFIED SPECIES, VARIETY OR CULTIVAR, IN HEALTHY CONDITION WITH NORMAL WELL DEVELOPED BRANCHES AND ROOT PATTERNS. PLANT MATERIAL MUST BE FREE OF OBJECTIONABLE FEATURES. PLANTS SHALL COMPLY IN ALL APPLICABLE RESPECTS WITH PROPER MOST RECENT STANDARDS AS SET FORTH IN THE AMERICAN ASSOCIATION OF NURSERYMEN'S "AMERICAN STANDARD OF NURSERY STOCK". ANSI Z60.1.

2. ORNAMENTALS AND SHRUBS SHALL BE CONTAINER GROWN AND WILL BE FREE OF DISEASE AND PESTS. ABSOLUTELY NO BARE ROOT MATERIALS. FERTILIZER OF 10-20-10: ONE PELLET OR 1-2 OZ. SHALL BE ADDED TO SOIL AT TIME OF PLANTING. ALL PLANT BEDS TO BE MULCHED TO A DEPTH OF 3" WITH HARDWOOD MULCH. PLANTING BEDS ARE TO BE FREE OF WEEDS AND GRASS. TREAT BEDS WITH A PRE-EMERGENT HERBICIDE PRIOR TO PLANTING AND MULCH PLACEMENT. APPLY IN ACCORDANCE WITH STANDARD TRADE PRACTICE. DO NOT APPLY HERBICIDE IN PEREN NIAL AREAS.

3. ALL TREES SHALL BE FERTILIZED WITH FERTILOME BRAND LIQUID ROOT STIMULATOR, 1.5 TABLESPOONS PER GAL. OF WATER. AS A SUBSTITUTE, 19-8-10 GRANULAR FERTILIZER, .75 LB. FOR 2" CAL. & 1.5 LBS. FOR 3" CAL., SHALL BE ADDED. INCORPORATE FERTILIZER INTO THE AMENDED PLANTING SOIL BEFORE PLANTING TREE. HOLE AREA FOR TREE TO BE TWICE (2x) THE DIAMETER OF THE ROOT BALL AND ROOT BALL SHALL BE MOUNDED. ALL TREES TO BE STAKED AND GUYED WITH A MINIMUM OF 2 WOOD OR STEEL 'T' POSTS AND PROTECTED W/ COVERING AT TREE W/ GUY WIRE. ADD MYKE PRO LANDSCAPE GRANULAR MYCCHORIZAE TO ALL PLANTING SOIL PITS PER MANUFACTURER'S RECOMMENDATIONS

4. ALL PLANT MATERIALS SHALL BE PROTECTED FROM THE DRYING ACTION OF THE SUN AND WIND AFTER BEING DUG, WHILE BEING TRANSPORTED, AND WHILE AWAITING PLANTING. BALLS OF PLANTS WHICH CANNOT BE PLANTED IMMEDIATELY SHALL BE PROTECTED FROM DRYING ACTION BY COVERING THEM WITH MOIST MULCH. PERIODICALLY, APPLY WATER TO MULCH-COVERED BALLS TO KEEP MOIST. IF PLANTING SHOULD OCCUR DURING GROWING SEASON, APPLY ANTI-DESICCANT TO LEAVES BEFORE TRANSPORT TO REDUCE THE LIKELIHOOD OF WINDBURN. REAPPLY ANTI- DESICCANT AFTER PLANTING TO REDUCE TRANSPIRATION.

5. AFTER PLANTING IS COMPLETED, REPAIR INJURIES TO ALL PLANTS AS REQUIRED. LIMIT AMOUNT OF PRUNING TO A MINIMUM TO REMOVE DEAD OR INJURED TWIGS AND BRANCHES. PRUNE IN SUCH A MANNER AS NOT TO CHANGE THE NATURAL HABIT OR SHAPE OF THE PLANT. MAKE CUTS FLUSH, LEAVING NO STUBS. CUTS OF ONE INCH OR MORE TO BE PAINTED WITH TREE PAINT. CEN-TRAL LEADERS SHALL NOT BE REMOVED.

6. THE INSTALLATION OF ALL PLANT MATERIALS SHALL BE IN COMPLIANCE WITH THE REQUIREMENTS OF THE CITY OF KANSAS CITY, MO.

7. ALL LANDSCAPE AREAS TO BE FREE OF ALL BUILDING DEBRIS AND TRASH. BACK FILLED WITH CLEAN FILL SOIL AND TOP DRESSED WITH 6" OF TOPSOIL. TOPSOIL SHALL HAVE A DH RANGE OF 5.5 TO 7 AND A 4% ORGANIC MATERIAL MINIMUM, ASTM D5268.

8. ALL PLANT BED AREAS TO RECEIVE DAIRY COW MANURE SOIL CONDITIONER AT A RATE OF 4.5 CU. YDS. PER 1000 SF. AND ORGANIC COMPOST AT A RATE OF 4.5 CU. YDS. PER 1000 SF. TO DETER-MINE THE AMOUNT OF PHOS-PHOROUS AND POTASSIUM THE CONTRACTOR SHALL PERFORM A SOIL TEST AND ADD THOSE FERTILIZERS ACCORDING TO THE TEST RESULTS. AFTER APPLYING SOIL CONDITIONER AND FERTILIZER, THOROUGHLY TILL AREA TO A DEPTH OF 12". CONTRACTOR TO INSTALL A PERMEABLE LANDSCAPE WEED CONTROL FABRIC, 3 OZ. PER SQ. YD. MIN. IN ALL PLANT BEDS EXCEPT IN AREAS OF GROUND COVER. PERENNIAL OR ANNUAL PLANTING. PLANT BEDS TO BE "MOUNDED" AS SHOWN ON DETAIL SHEET L2.00. ALL PLANT MATERIAL. PLANT BEDS. MULCH AND EDGING TO BE INSTALLED PER LANDSCAPE PLANS AND DETAILS. ADD MYKE PRO LANDSCAPE GRANULAR MYCCHORIZAE TO ALL PLANTING SOIL PITS PER MANUFACTURER'S RECOMMENDATIONS.

9. REESTABLISH FINISH GRADES TO WITHIN ALLOWABLE TOLERANCES ALLOWING 1-1/2" FOR SOD AND 3" FOR MULCH IN PLANT BEDS. HAND RAKE ALL AREAS TO SMOOTH EVEN SURFACES FREE OF DEBRIS, CLODS, ROCKS, AND VEGETATIVE MATTER GREATER THAN 1".

10. PLANT BEDS SHALL BE MULCHED WITH 3" DEEP DARK MOCHA HARDWOOD MULCH

IN LOCATIONS LABELED ROCK ON PLANS USE 3" ROCK INSTALLED OVER A PERMEABLE WEED BARRIER. ROCK TO BE 3" DEEP SMOOTH RIVER COBBLE, 2" TO 4" DIA., IN EARTH TONE BROWN & GRAY COLORS GRAY. PERMEABLE LANDSCAPE WEED CONTROL FABRIC (PROPEX INC OR GEOTEX 401, MINIMUM 3oz, PER SQ, YD, WITH 130LBS OF TENSILE STRENGTH. BARRIER SHALL BE A PERMEABLE SPUN BOUND POLYPROPYLENE.

ORNAMENTAL GRASSES, GROUND COVER AND PERENNIAL PLANT BED AREAS TO BE MULCHED WITH 3" OF DARK MOCHA HARDWOOD MULCH. IN AREAS OF STEEP SLOPES AN EROSION MAT IS TO BE INSTALLED. ACTUAL LOCATIONS AND EXTENT OF EROSION MAT TO BE DETERMINED IN FIELD.

11. ALL PLANT BEDS TO BE SEPARATED FROM LAWN AREAS WITH A CULTIVATED LANDSCAPE EDGE. STEEL LANDSCAPE EDGING MAY BE USED AS AN ADD ALTERNATE. A CULTIVATED EDGE SHALL BE INSTALLED TO SEPARATE GROUND COVER VEGETATION TYPES.

12. THE EXACT LOCATION OF ALL UTILITIES, STRUCTURES, AND UNDERGROUND UTILITIES SHALL BE DETERMINED AND VERIFIED ON SITE BY THE LANDSCAPE CONTRACTOR PRIOR TO INSTALLA-TION OF THE MATERIALS. DAMAGE TO EXISTING UTILITIES AND OR STRUCTURES SHALL BE REPLACED TO THEIR ORIGINAL CONDITION BY THE LANDSCAPE CONTRACTOR AT NO COST TO THE OWNER.

13. LANDSCAPE CONTRACTOR IS RESPONSIBLE FOR OBTAINING ALL NECESSARY PERMITS AND APPROVALS AND REQ'D INSPECTIONS BY LEGAL AUTHORITIES. THE LANDSCAPE CONTRACTOR SHALL UNCONDITIONALLY GUARANTEE ALL PLANT MATERIAL FOR ONE CALENDAR YEAR.

14. ANY SUBSTITUTIONS OF DEVIATIONS SHALL BE REQUESTED IN WRITING BY THE CONTRACTOR FOR APPROVAL BY THE OWNER OR LANDSCAPE ARCHITECT.

15. WATER: THE GRASS SHALL BE WATERED AT LEAST TWICE A WEEK FOR THE FIRST (3) WEEKS AFTER PLANTING. THE WATER AMOUNT FOR EACH WEEKLY WATERING SHALL BE AT LEAST EQUIVA-LENT TO (1) INCH OF RAINFALL. WATER USED IN THIS WORK SHALL BE FURNISHED BY THE OWNER AND WILL BE SUITABLE FOR IRRIGATION AND FREE FROM INGREDIENTS HARMFUL TO PLANT LIFE.

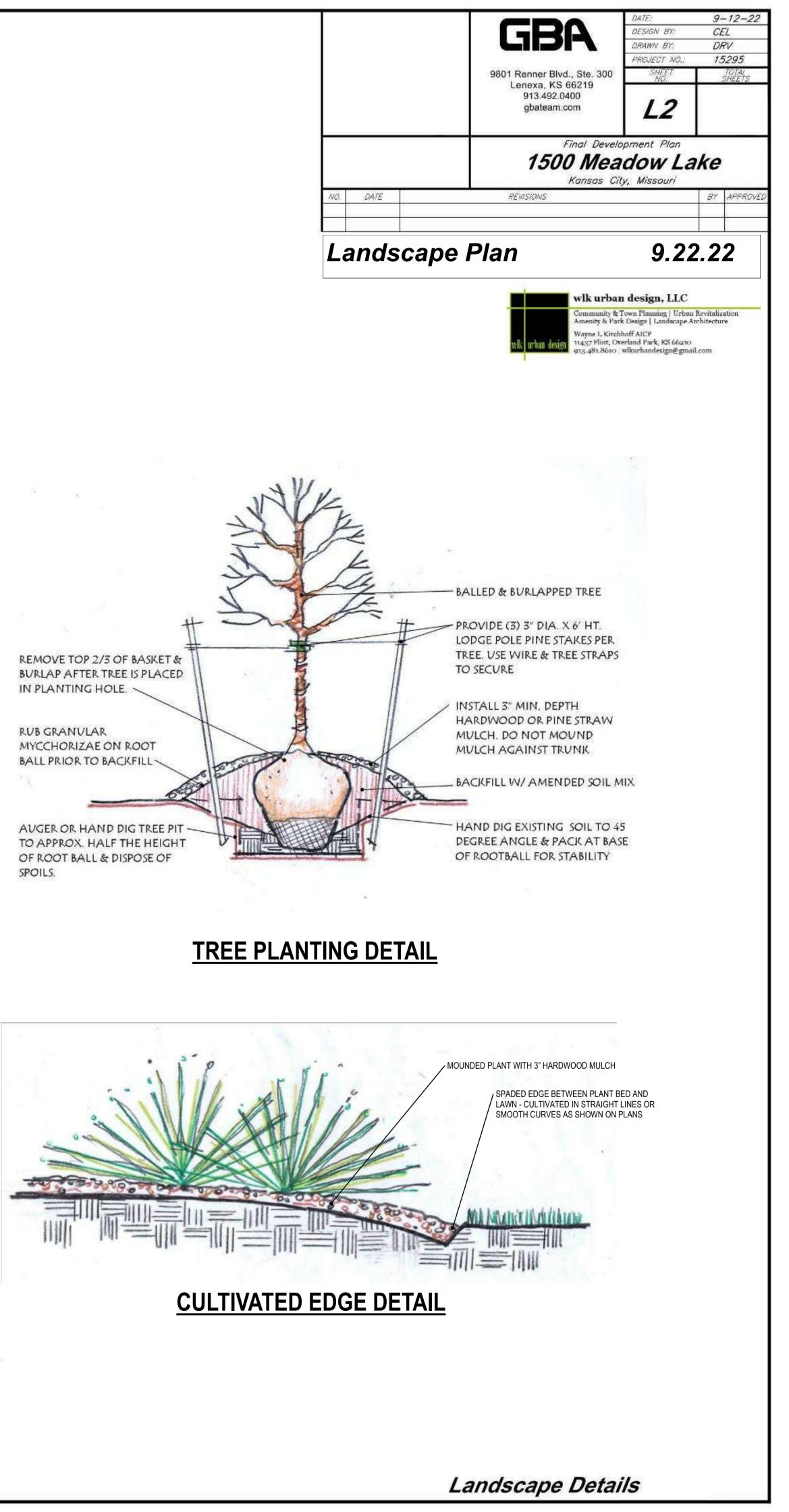
16. THE LANDSCAPE CONTRACTOR IS RESPONSIBLE FOR THE DESIGN, OBTAINING AND INSTALLATION OF 'ALL' IRRIGATION COMPONENTS, SLEEVING, PIPE, METERS, PERMITS, CONNECTION AND CONTROL SYSTEMS. DESIGN DRAWINGS OF THE PROPOSED IRRIGATION SYSTEM SHALL BE SUBMITTED TO THE CITY FOR REVIEW AND APPROVAL PRIOR TO INSTALLATION. CONTRACTOR IS RE-SPONSIBLE FOR ANY REPAIR OF DAMAGE OF EXISTING IRRIGATION SYSTEM DURING CONSTRUCTION.

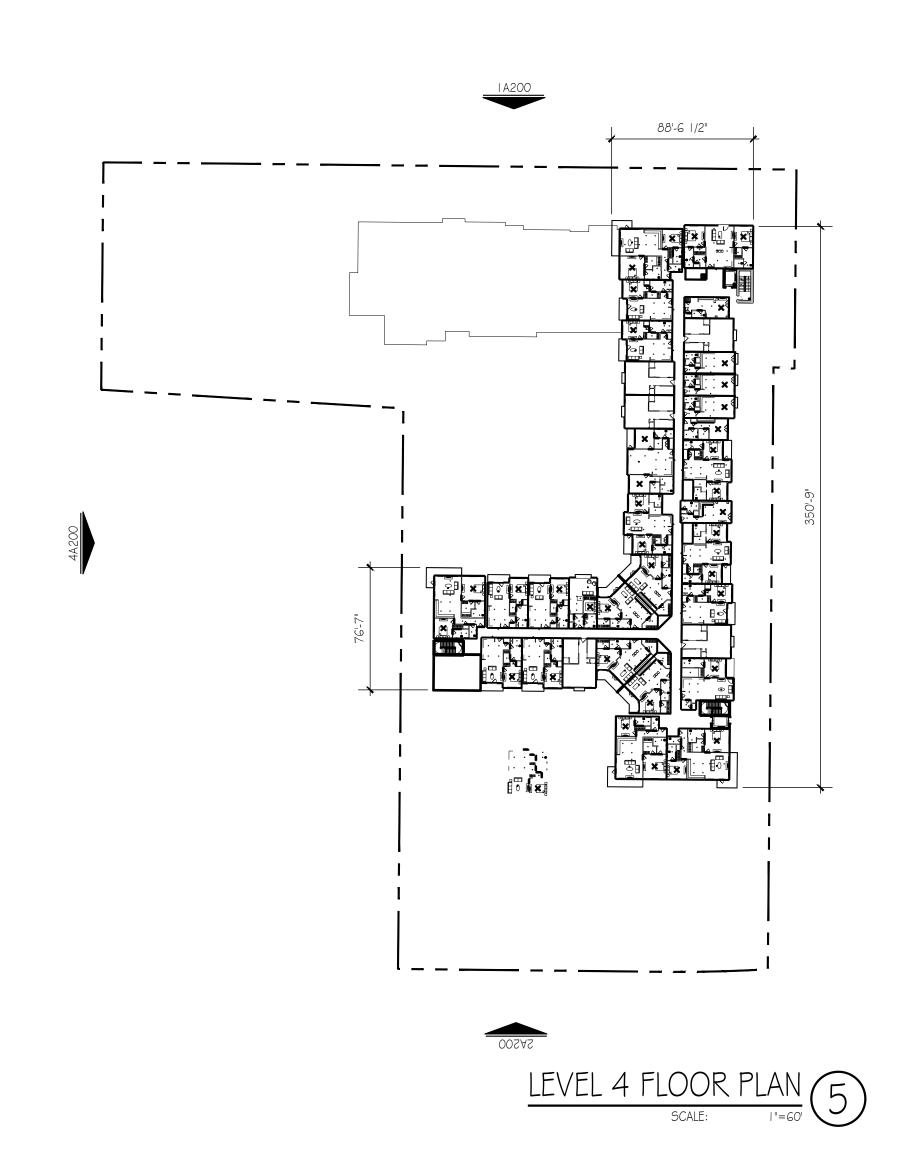
17. EROSION CONTROL MAT TO BE NORTH AMERICAN SC 150-BN BIODEGRADABLE MAT OR EQUIVALENT

18. LAWN AREAS: LAWN AREAS TO BE SODDED IN LOCATIONS SHOWN ON PLANS. SOD SHALL COMPLY WITH THE U.S. DEPT. OF AGRICULTURE RULES AND REGULATIONS UNDER THE FEDERAL SEED ACT AND EQUAL IN QUALITY TO STANDARDS FOR CERTIFIED SEED. SOD SHALL BE: TURF-TYPE TALL FESCUE BLEND OF 3 TYPES OF TURF TYPE TALL FESCUE SIMILAR TO THE FOLLOWING SEED BLEND:

TITAN LTD FESCUE FALCON IV TALL FESCUE 2ND MILLENNIUM TALL FESCUE

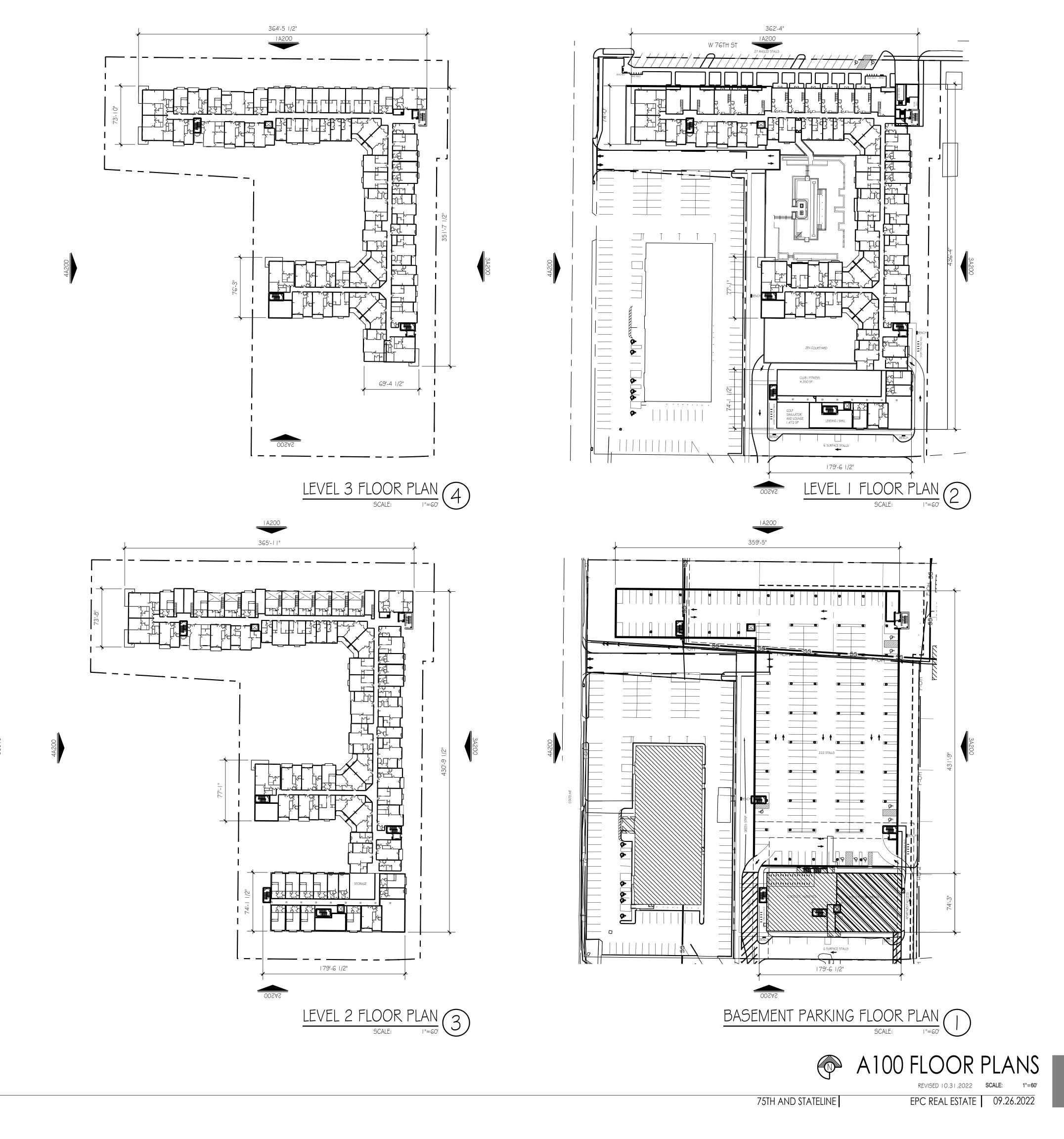
BLUEGRASS OR MESH ADDED TO FORM SOD






8813 PENROSE LANE, SUITE 400 • LENEXA, KS 66219 ph: 913.649.8181 • fx: 913.649.1275 • www.klover.net


kloverarchitects




РОР









SYMBOL	DESCRIPTIO
BK-1	RED BRICK
(C5-1)	CAST STON
C5-2)	CAST IN PLA
(EIFS-I)	LIGHT GRAY
(MT-I)	LIGHT GRAY
(MT-2)	DARK GRAY
(SF-1)	STORE FROM
(SF-2)	STORE FROM
WD-I	BLUE WOOD
WD-2	LIGHT GRAY
(WD-3)	WOOD SIDIN

EPC REAL ESTATE 09.26.2022

75TH AND STATE LIN

EPC REAL ESTAT

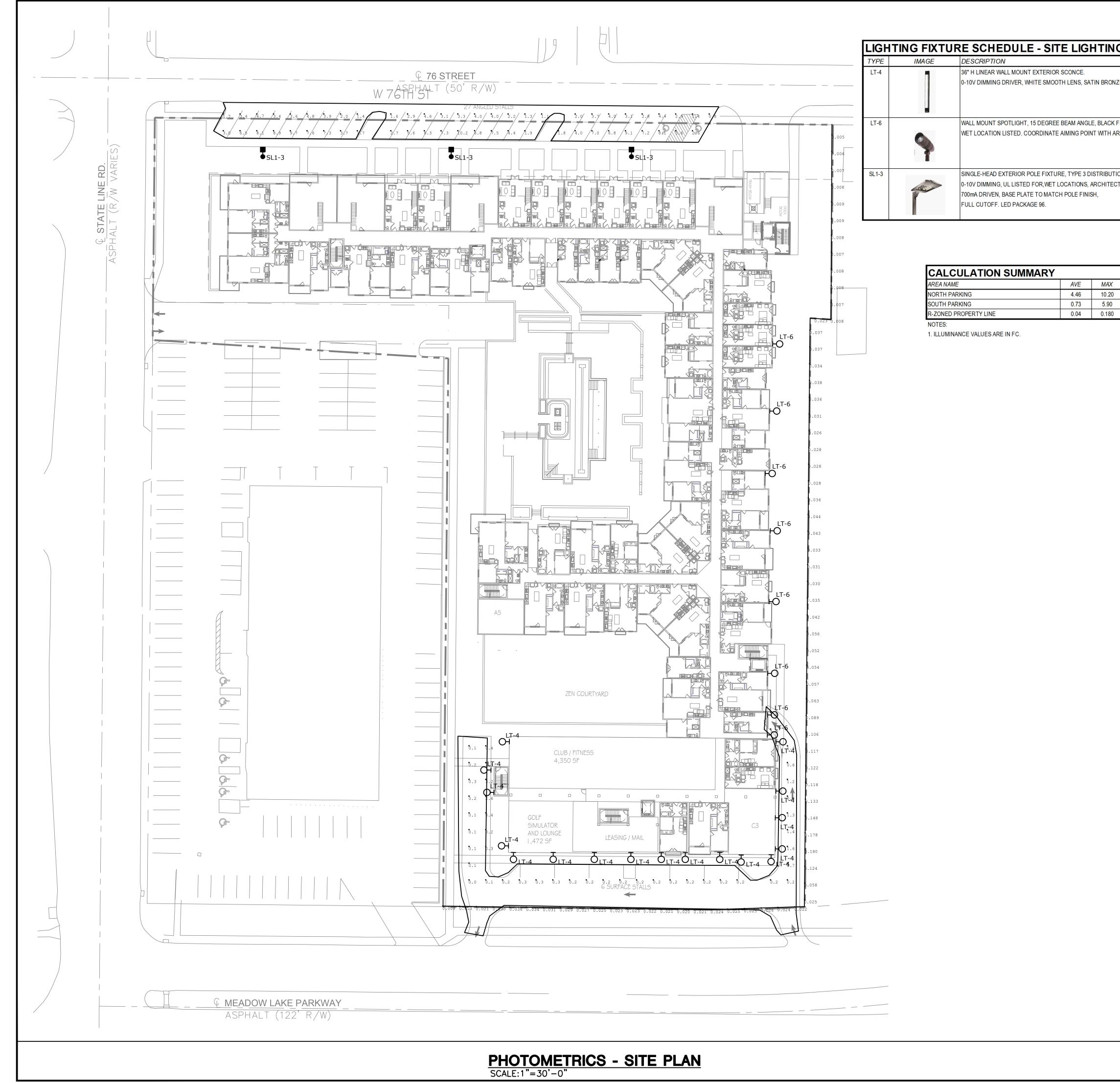
22042.001











\_\_ME201P.c 11:38:20 11:39:20 awings\01-2226500\_ October 28, 2022 1 October 28, 2022 1 1500 Meadowlake KCM0 X:\22\22265\22265O0\Drawi Acybulski Friday, O Alex Cybulski Friday, C

p M A M A

PROJECT NAME: AUTOCAD FILE LOCATION \ NAME: LAST CORRECTION BY ♦ DATE ♦ TIME: PLOTTED BY ♦ DATE ♦ TIME:

G					
	MOUNTING	LAMP	VOLTS	MANUFACTURER	VA
	SURFACE	LED	UNV	LIGHTWAY NECW-436-LED	11
ZE FINISH,	WALL	1225 LUMENS		OR APPROVED EQUAL	
		3000K			
		80+ CRI			
FINISH	SURFACE	LED	UNV	KICHLER 16212	10
RCHITECT.	WALL	831 LUMENS		OR APPROVED EQUAL	
		3000K			
		80+ CRI			
ON,	SQUARE POLE	LED	120/277	KIM LIGHTING ALTITUDE	135
CT TO SELECT FINISH,	20'-0"	20,972 LUMENS		OR APPROVED EQUAL	
		3000K			
		80+ CRI			

AVE	MAX	MIN	AVE/MIN	MAX/MIN
4.46	10.20	0.80	5.58	12.75
0.73	5.90	0.10	7.30	59.00
0.04	0.180	0.01	8.40	36.00

**hcklover**archite Ч Т Ч THIS DRAWING has been prepared by the Architect, or prepared under his direct supervision as an instrument of service and is intended for use only on this project. All Drawings, Specifications, ideas and designs, including the overall layout, form, arrangement, and composition of spaces and elements portrayed, constitute the original, unpublished Work of the Architect. Any reproduction, use, or disclosure of the information

SUIT 913.

contained herein without the written consent of the Architect is strictly prohibited. C H.C. KLOVER ARCHITECT THE ARCHITECT DISCLAIMS responsibility for the existing building structure, site conditions, existing construction elements, or any documents, drawings or other instruments used for any part of this

Project which do not bear the Architect's seal. The Architect's services are undertaken only in the interest of the Project Owner. No obligation is assumed by the Architect for the benefit of any other entity. RELATED DOCUMENTS: This Drawing is a single component of an integrated set of Construction Documents. General and Supplementary Conditions of the Contract, General Requirements, Specifications and other Drawings may affect the Work described. Failure to review and integrate the design intent of the whole of the Construction Documents does not relieve the Contractor from providing a complete Project. COMPLY WITH all laws, codes, ordinances and regulations with authorities having jurisdiction and with requirements of the Landlord, if applicable. Do not start Work until all permits and required approvals are obtained. VERIFY ACTUAL CONDITIONS and dimensions prior to construction. Commencement of work constitutes verification and acceptance of all existing conditions. Application of a material or equipment item to Work installed by others constitutes acceptance of that Work, and assumption of responsibility for satisfactory installation. DIMENSIONS SHOWN are to finish face of a material unless otherwise indicated. CALCULATE & MEASURE dimensions - DO NOT SCALE drawings unless otherwise directed.

project title



## project number

drawing issuance

PHOTOMETRICS

22042.0

09-23-2022


drawing revisions No. Description:

Date:

professional seal

DATE SIGNED:

drawing title





# Exhibit 2 - CD-CPC-2022-00191 Area Plan Amendment

FOUND 1/2"

TE TE

REBAR

LINE RD.

T<u>(R</u>

ST AL

\_ T'L

N00°3β'31"E

**SDMH** SE

40.05'

FOUND 1/2" REBAR W/

MO 2001015274 CAP

¢L7

LOT 1, BLOCK 25

MEADOW LAKE

DOC. # A943224

BK.26-PG.64

)OC. # K-1194

DOC. # K-119422

BK.K-2694 PG.1862

SHOWN IN TITLE REPORT

PROPERTY DESCRIPTION: AS PROVIDED BY CHICAGO TITLE INSURANCE COMPANY TRACT 1:

ALL THAT PART OF LOT A, BLOCK 25, MEADOW LAKE, A SUBDIVISION IN KANSAS CITY, JACKSON COUNTY, MISSOURI, LYING EAST OF A LINE DRAWN 210.00 FEET WEST OF AND PARALLEL TO THE EAST LINE OF SAID LOT A, AND A STRIP OF LAND 21.0 FEET WIDE DESCRIBED AS FOLLOWS: BEGINNING AT THE NORTHWEST CORNER OF THE ABOVE DESCRIBED TRACT; THENCE SOUTH ALONG THE WEST LINE OF SAID TRACT 109.0 FEET; THENCE WEST ALONG A LINE MAKING A RIGHT ANGLE WITH THE WEST LINE OF SAID TRACT 21.0 FEET; THENCE NORTH ALONG A LINE PARALLEL TO THE WEST LINE OF SAID TRACT TO THE NORTH LINE OF SAID LOT A; THENCE EASTERLY ALONG THE NORTH LINE OF SAID LOT A; A TO THE POINT OF BEGINNING. ALL THAT PART OF LOT A, BLOCK 25, MEADOW LAKE,

## TRACT 2:

ALL THAT PART OF LOT A, BLOCK 25, MEADOW LAKE, A SUBDIVISION IN KANSAS CITY, JACKSON COUNTY, MISSOURI, DESCRIBED AS FOLLOWS: BEGINNING AT A POINT IN THE SOUTH LINE OF SAID LOT A, WHICH IS 210 FEET EAST OF THE SOUTHWEST CORNER THEREOF, SAID POINT BEING 210 FEET WEST OF THE EAST LINE OF SAID LOT A; THENCE NORTH PARALLEL TO THE EAST LINE OF SAID LOT A, A DISTANCE OF 280.26 FEET TO A POINT WHICH IS 109 FEET SOUTH OF THE NORTH LINE OF SAID LOT A; THENCE WEST 21 FEET; THENCE SOUTH PARALLEL TO THE EAST LINE OF SAID LOT A, A DISTANCE OF 280.26 FEET TO A POINT IN THE SOUTH LINE OF SAID LOT A; THENCE EAST ALONG SAID SOUTH LINE 21 FEET TO THE POINT OF BEGINNING.

## TRACT 3:

ALL THAT PART OF LOT A, BLOCK 25, MEADOW LAKE, A SUBDIVISION IN KANSAS CITY, JACKSON COUNTY, MISSOURI, DESCRIBED AS FOLLOWS: BEGINNING AT THE NORTHWEST CORNER OF SAID LOT A; THENCE SOUTH ALONG THE WEST LINE OF SAID LOT A, A DISTANCE OF 40 FEET; THENCE EAST PARALLEL TO THE NORTH LINE OF SAID LOT A, A DISTANCE OF 189.25 FEET; THENCE NORTH PARALLEL TO THE WEST LINE OF SAID LOT A, A DISTANCE OF 40 FEET TO A POINT IN THE NORTH LINE OF SAID LOT A WHICH IS 189.25 FEET EAST OF THE NORTHWEST CORNER THEREOF; THENCE WEST ALONG THE SAID NORTH LINE TO THE POINT OF BEGINNING.

## TITLE RELATED NOTES: SCHEDULE B EXCEPTIONS

ITEM 9 — BUILDING LINES, RESTRICTIONS, UTILITY, DRAINAGE, STORM SEWER, SANITARY SEWER, AND WATERLINE EASEMENTS SHOWN ON THE PLAT RECORDED AS DOCUMENT NO. A943224 IN PLAT BOOK B-26 AT PAGE 64. RESERVATION OF LOT A, FOR BUSINESS USE IN THE RECORDED PLAT OF SAID SUBDIVISION, RECORDED AS DOCUMENT NO. A943224 IN BOOK B26 AT PAGE 64. -THIS ITEM AFFECTS THE SUBJECT PROPERTY AND IS SHOWN HEREON

ITEM 10 - COVENANTS, CONDITIONS, RESTRICTIONS AND EASEMENTS BUT OMITTING ANY COVENANTS OR RESTRICTIONS, IF ANY, INCLUDING BUT NOT LIMITED TO THOSE BASED UPON RACE. COLOR, RELIGION, SEX, SEXUAL ORIENTATION, FAMILIAL STATUS, MARITAL STATUS, DISABILITY, HANDICAP, NATIONAL ORIGIN, ANCESTRY, SOURCE OF INCOME, GENDER, GENDER IDENTITY, GENDER EXPRESSION, MEDICAL CONDITION OR GENETIC INFORMATION, AS SET FORTH IN APPLICABLE STATE OR FEDERAL LAWS, EXCEPT TO THE EXTENT THAT SAID COVENANT OR RESTRICTION IS PERMITTED BY APPLICABLE LAW, AS SET FORTH IN THE DOCUMENT RECORDED AS DOCUMENT NO. A943224 IN BOOK B26 AT PAGE 64.

-THIS ITEM IS A NON-SURVEY ITEM AND IS NOT SHOWN HEREON.

ITEM 11 - TERMS, PROVISIONS, COVENANTS, RESTRICTIONS, INCLUDING A PROVISION FOR ASSESSMENTS AND THE HOME ASSOCIATION DECLARATION BUT OMITTING ANY COVENANTS OR RESTRICTIONS, IF ANY, INCLUDING BUT NOT LIMITED TO THOSE BASED UPON RACE, COLOR, RELIGION. SEX. SEXUAL ORIENTATION. FAMILIAL STATUS. MARITAL STATUS. DISABILITY. HANDICAP. NATIONAL ORIGIN, ANCESTRY, OR SOURCE OF INCOME, GENDER, GENDER IDENTITY, GENDER EXPRESSION, MEDICAL CONDITION OR GENETIC INFORMATION, AS SET FORTH IN APPLICABLE STATE OR FEDERAL LAWS, EXCEPT TO THE EXTENT THAT SAID COVENANT OR RESTRICTION IS PERMITTED BY APPLICABLE LAW, AS SET FORTH IN THE DOCUMENT AS DOCUMENT NO. B39662 IN BOOK B4456 AT PAGE 685 AND AMENDED BY DOCUMENT NO. B177620 IN BOOK B4994 AT PAGE 337. -THE TERMS OF THESE DOCUMENTS AFFECT THE SUBJECT PROPERTY, HOWEVER THERE IS NOTHING TO PLOT OR SHOW HEREON.

ITEM 12 - EASEMENT BY THE INSTRUMENT RECORDED AS DOCUMENT NO. B543323 IN BOOK B5873 AT PAGE 712. -THIS ITEM AFFECTS THE SUBJECT PROPERTY AND IS SHOWN HEREON.

ITEM 13 - EASEMENT FOR PUBLIC UTILITY BY THE INSTRUMENT RECORDED AS DOCUMENT NO. A943224 IN BOOK B26 AT PAGE 64. -THIS ITEM AFFECTS THE SUBJECT PROPERTY AND IS SHOWN HEREON.

ITEM 14 - EASEMENT FOR SUPPORT OF EMBANKMENT IN THE DOCUMENT RECORDED AS ORDINANCE NO. 33373, AND SUIT NO. 706422.

-THE TERMS OF THESE DOCUMENTS AFFECT THE SUBJECT PROPERTY, HOWEVER THERE IS NOTHING TO PLOT OR SHOW HEREON.

ITEM 15 - AN UNRECORDED LEASE WITH CERTAIN TERMS, COVENANTS, CONDITIONS AND PROVISIONS SET FORTH THEREIN AS DISCLOSED BY THE DOCUMENT ENTITLED: MEMORANDUM OF BUILDING AND ROOFTOP LEASE AGREEMENT LESSOR: V.N.A. CORPORATION, A MISSOURI NOT-FOR-PROFIT CORPORATION LESSEE: VERIZON WIRELESS (VAW) LLC D/B/A VERIZON WIRELESS RECORDING DATE: JANUARY 28, 2010

RECORDING NO: 2010E0009274,

-THIS DOCUMENT AFFECTS THE SUBJECT PROPERTY AND IS SHOWN HEREON. MEMORANDUM OF ROOPTOP LEASE AND ASSIGNMENT AGREEMENT RECORDED MARCH 31, 2017 AS

DOCUMENT NO. 2017E0028171. -THIS DOCUMENT AFFECTS HOWEVER IT IS NOT A SURVEY MATTER AND IS NOT SHOW HEREON.

ITEM 16 - TERMS AND PROVISIONS OF COMMUNICATIONS SITE LEASE AGREEMENT BETWEEN SPRINT SPECTRUM REALTY COMPANY, L.P., AS SUCCESSOR IN INTEREST TO CLEAR WIRELESS LLC, AND OWNER DATED NOVEMBER 23, 2009, AS AMENDED BY THAT CERTAIN FIRST AMENDMENT TO SITE LEASE AGREEMENT DATED SEPTEMBER 24, 2010 AND THAT CERTAIN SECOND AMENDMENT TO SITE LEASE AGREEMENT DATED FEBRUARY 27, 2015, AS SUCH AGREEMENT MAY HAVE BEEN FURTHER AMENDED OR ASSIGNED.

-THIS ITEM MAY AFFECT THE SUBJECT PROPERTY HOWEVER NO DOCUMENT WAS PROVIDED.

ITEM 17 - STATE COURT JUDGMENTS, STATE TAX LIENS, AND FEDERAL TAX LIENS, IF ANY, AGAINST THE PARTY(IES) TO BE INSURED AS OWNER(S) -THIS IS A NON-SURVEY ITEM AND IS NOT SHOWN HEREON.

ITEM 18 - TENANCY RIGHTS, EITHER AS MONTH TO MONTH OR BY VIRTUE OF WRITTEN LEASES, OF PERSONS NOW IN POSSESSION OF ANY PART OF THE LAND.

-THIS IS A NON-SURVEY ITEM AND IS NOT SHOWN HEREON

SURVEY PREPARED FOR:

AREA REAL ESTATE ADVISORS 4800 MAIN STREET, STE 100 KANSAS CITY, MO 64112

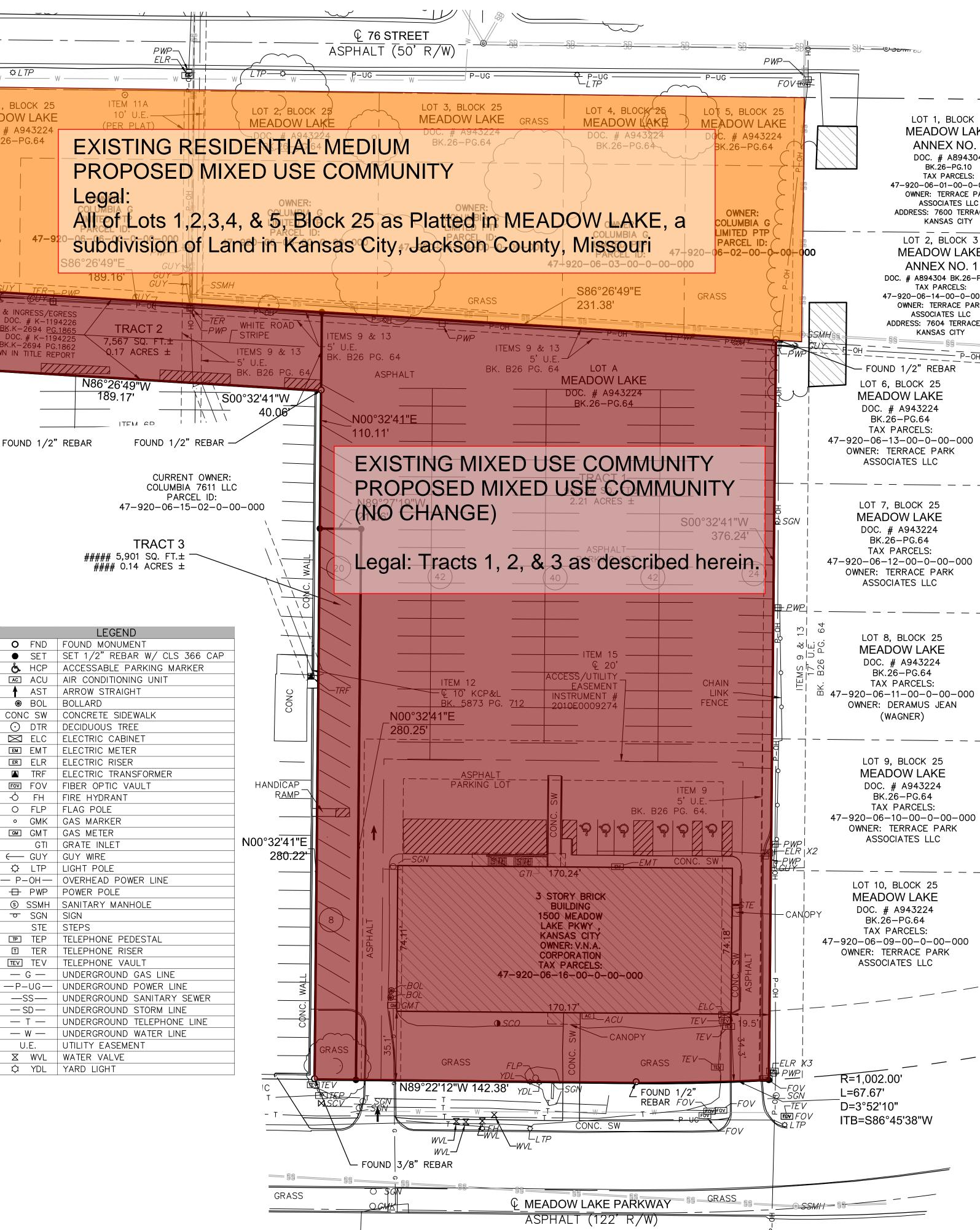
FOUND 1/2" REBAR

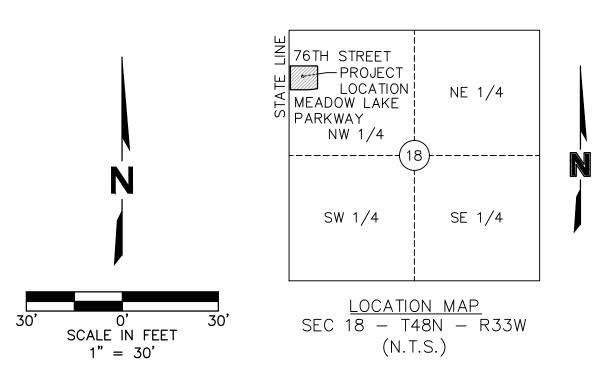
189.17

Legal:

U FIND	FOUND MONOMEN
● SET	SET 1/2" REBAR
🔥 НСР	ACCESSABLE PAR
LAC ACU	AIR CONDITIONING
AST	ARROW STRAIGHT
🟶 BOL	BOLLARD
CONC SW	CONCRETE SIDEW
🛈 DTR	DECIDUOUS TREE
ELC ELC	ELECTRIC CABINE
EM EMT	ELECTRIC METER
ER ELR	ELECTRIC RISER
TRF	ELECTRIC TRANSF
FOV FOV	FIBER OPTIC VAU
-Ó FH	FIRE HYDRANT
O FLP	FLAG POLE
• GMK	GAS MARKER
GM GMT	GAS METER
GTI	GRATE INLET
← GUY	GUY WIRE
Ø LTP	LIGHT POLE
— P-OH—	OVERHEAD POWER
+ PWP	POWER POLE
S SSMH	SANITARY MANHO
SGN	SIGN
STE	STEPS
TEP	TELEPHONE PEDE
I TER	TELEPHONE RISER
τέν τεν	TELEPHONE VAUL
— G —	UNDERGROUND G
-P-UG-	UNDERGROUND PO
—SS—	UNDERGROUND SA
— SD —	UNDERGROUND S
— т —	UNDERGROUND TE
— w —	UNDERGROUND W
U.E.	UTILITY EASEMEN
X WVL	WATER VALVE
¢ YDL	YARD LIGHT

# ALTA/NSPS LAND TITLE SURVEY OF **1500 MEADOW LANE PKWY** NW 1/4, SEC. 18 - T48N - R33W KANSAS CITY, JACKSON COUNTY, MISSOURI





ALTA/NSPS TABLE A NOTES

LOT 1, BLOCK 3

**MEADOW LAKE** 

ANNEX NO. 1

DOC. # A894304

BK.26-PG.10 TAX PARCELS:

47-920-06-01-00-0-00-000

OWNER: TERRACE PARK

ASSOCIATES LLC

ADDRESS: 7600 TERRACE ST,

KANSAS CITY

LOT 2, BLOCK 3

MEADOW LAKE

ANNEX NO. 1 DOC. # A894304 BK.26-PG.10

TAX PARCELS:

47-920-06-14-00-0-00-000

OWNER: TERRACE PARK

ASSOCIATES LLC

ADDRESS: 7604 TERRACE ST.

KANSAS CITY

— Р-<u>ОН</u>\_\_\_\_

1. MONUMENTS FOR THIS SURVEY HAVE BEEN FOUND OR SET AS SHOWN ON THIS PLAT.

2. THE PHYSICAL ADDRESS OF THE SUBJECT TRACT IS 1500 MEADOW LAKE PKWY KANSAS CITY MO, 64114

3. ACCORDING TO "FLOOD INSURANCE RATE MAP" COMMUNITY PANEL NO. 29095C0376G, MAP REVISED JANUARY 20, 2017, AS PUBLISHED BY THE FEDERAL EMERGENCY MANAGEMENT AGENCY, THIS PROPERTY LIES WITHIN FLOOD ZONE "X" (AREAS DETERMINED TO BE OUTSIDE THE 0.2% ANNUAL CHANCE FLOODPLAIN)

NOTE: THIS STATEMENT IS PROVIDED FOR INFORMATIONAL PURPOSES ONLY AND SHALL IN NO WAY CONSTITUTE A BASIS FOR A FLOOD CERTIFICATE. NO FIELD WORK WAS PERFORMED TO ESTABLISH THE BOUNDARIES OF THIS ZONE. THE INFORMATION WAS DERIVED BY SCALING THE SUBJECT PROPERTY ON THE ABOVE REFERENCED MAP

4. THE SUBJECT PROPERTIES CONTAINS TRACT 1: 96,339 SQUARE FEET OR 2.21 ACRES MORE OR LESS TRACT 2: 7,567 SQUARE FEET OR 0.17 ACRES MORE OR LESS TRACT 3: 5,901 SQUARE FEET OR 0.14 ACRES MORE OR LESS COMBINED: 109,807 SQUARE FEET OR 2.52 ACRES MORE OR LESS

7A. EXTERIOR DIMENSIONS OF ALL BUILDINGS ARE SHOWN AT GROUND LEVEL.

8. ALL SUBSTANTIAL FEATURES OBSERVED IN THE PROCESS OF CONDUCTING THE FIELDWORK ARE SHOWN ON THIS SURVEY.

9. THERE ARE VISIBLE PAINTED PARKING STALLS ON THE SUBJECT PROPERTY

STANDARD PARKING STALLS. .176 ADA (DISABLED) PARKING STALLS .. .182 TOTAL

NOTE: THIS SURVEY MAKES NO CLAIMS THAT THE QUANTITY, SIZE OR DIMENSIONS OF ANY PARKING STALLS ON THIS PROPERTY ARE IN COMPLIANCE WITH THE CONTROLLING JURISDICTION'S REQUIREMENTS.

11A. THE UNDERGROUND UTILITIES SHOWN HEREON HAVE BEEN LOCATED FROM FIELD SURVEY INFORMATION. EXISTING DRAWINGS AND MARKING PROVIDED BY MISSOURI ONE CALL SYSTEM, INC. FROM ONE CALL REQUEST NUMBERS 220420347, 220420348, & 220440350. THE SURVEYOR MAKES NO GUARANTEE THAT UNDERGROUND UTILITIES SHOWN COMPRISE ALL SUCH UTILITIES IN THE AREA, EITHER IN SERVICE OR ABANDONED. THE SURVEYOR FURTHER DOES NOT CERTIFY THAT THEY ARE LOCATED AS ACCURATELY AS POSSIBLE FROM INFORMATION AVAILABLE AT THE TIME OF SURVEY. THE SURVEYOR HAS NOT PHYSICALLY LOCATED THE UNDERGROUND FACILITIES.

13. THE NAMES OF ADJOINING OWNERS ACCORDING TO CURRENT TAX RECORDS FOUND ON-LINE WITHIN THE JACKSON COUNTY, MISSOURI GIS MAPS ARE SHOWN ON THIS SURVEY.

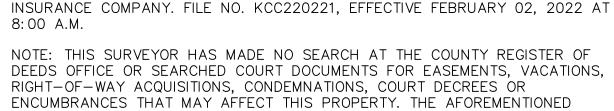
## SURVEYORS NOTES:

03-03-2022 - 1ST SUBMITTAL drawn by: surveved by: KH-RN-TO checked by: SFS approved by: project no.: 022-01018 file name: V\_ALTA\_022-01018.DWG

DATE OF SURVEY

ITB=S86°45'38"W

(WAGNER)



1. PROPERTY INFORMATION REFERENCING THIS SURVEY WAS TAKEN FROM THE

COMMITMENT FOR TITLE INSURANCE REPORT. ISSUED BY CHICAGO TITLE

ITEMS SHOWN HEREON, IF ANY, ARE BASED ENTIRELY UPON THE TITLE REPORT, COMMITMENT, OR OWNERSHIP AND ENCUMBRANCE REPORT CITED ABOVE, BY DOCUMENTS FOUND IN THIS FIRMS POSSESSION, DOCUMENTS OBTAINED FROM OTHER SOURCES, OR OTHER INFORMATION THAT PROMPTED A SPECIFIC SEARCH FOR SUCH ITEMS. IF ANY OTHER EASEMENTS, VACATIONS, RIGHT-OF-WAY ACQUISITIONS, CONDEMNATIONS, COURT DECREES OR ENCUMBRANCES AFFECT THIS PROPERTY THEIR EXISTENCE IS UNKNOWN TO THIS SURVEYOR AND ARE THEREFORE NOT SHOWN.

2. BEARINGS USED HEREON ARE BASED ON THE MISSOURI STATE PLANE COORDINATE SYSTEM, NAD 1983. WEST ZONE.

## SURVEYORS CERTIFICATION:

\_\_\_\_\_

TO: AREA REAL ESTATE ADVISORS, EPC REAL ESTATE GROUP, LLC, A KANSAS LIMITED LIABILITY COMPANY, V.N.A. CORPORATION, A MISSOURI NOT FOR PROFIT CORPORATION, CHICAGO TITLE INSURANCE COMPANY:

THIS IS TO CERTIFY THAT THIS MAP OR PLAT AND THE SURVEY ON WHICH IT IS BASED WERE MADE IN ACCORDANCE WITH THE 2022 MINIMUM STANDARD DETAIL REQUIREMENTS FOR ALTA/NSPS LAND TITLE SURVEYS, JOINTLY ESTABLISHED AND ADOPTED BY ALTA AND NSPS, AND INCLUDES ITEMS 1, 2, 3, 4, 7A, 8, 9, 11A, AND 13 OF TABLE A THEREOF. THE FIELDWORK WAS COMPLETED ON FEBRUARY 22, 2022.



OLSSON, MO CLS 366 JASON S. ROUDEBUSH, MO PLS 2002014092 MARCH 03, 2022 JROUDEBUSH@OLSSON.COM

SHEET 1 of 1

## ARTICLE V.C.1.a.

## FORM LLC

## LIMITED LIABLITY COMPANY CONSENT

State of						
County of _	) ss JOHNSON					
I,	TERRANCE P. O'LEARY (Print Name)	a member of				
MEADOW I	MEADOW LAKE APARTMENTS, LLC, owner of the property described in the application for					
	Rezoning from Districtto D	vistrict				
	Special Use Permit					
		OUNTRY CLUB/WALDO AREA				
	Pl Major Amendment	LAN AMENDMENT				
	Final Plan					
	Administrative Approval					
acknowledg	ge the submission of said application of	n behalf of said company and agree to bind the				
subject prop	perty on behalf of said company in acc	ordance with the submitted plan and with any				
representati	ion made by					
		Signature Manster				
		Title or Office				
Subscribed and sworn to before me a notary public this $25$ day of						
Octibe	۲ <u>,</u> 20 <u>22</u> .	Notary Public				
My commis	ssion expires:					
1/27/2	2026	GINA JOHNSON My Appointment Expires January 27, 2026				

ŧ

## Meeting Sign-In Sheet

# Project Name and Address

Name	Address	Phone	Email
Andy Moore	647 W 66th Terrace, Kansas City, MO 64113	913-375-0154	andy@moore.com
David Moore	647 W 66th Terrace, Kansas City, MO 64113	816-210-4400	david@moore.com
Davin Sederquist	4200 Genessee Kansas City, MO 64111	816-878-4928	davin@quistllc.com
Steve Wheeler	4200 Genessee Kansas City, MO 64111	816-716-1267	steve@sederson.com
Dominic Tutera	7611 State Line Rd, Suite 301 Kansas City, MO 64114	913-626-0816	dft@tutera.com
Marilyn Borel	8019 El Monte Prairie Village, KS 66208	913-708-1917	mmborel@sbcglobal.net
Jack Foster - ZOOM ATTENDEE			





# Public Meeting Summary Form

Project Case #

Meeting Date:

Meeting Location:

Meeting Time (include start and end time):

Additional Comments (optional):